- Scientific drilling projects in ancient lakes:
- 2 Integrating geological and biological histories
- 3 Thomas Wilke<sup>a,\*</sup>, Bernd Wagner<sup>b,c</sup>, Bert Van Bocxlaer<sup>a,d,e</sup>, Christian Albrecht<sup>a</sup>, Daniel Ariztegui<sup>f</sup>,
- 4 Diana Delicado<sup>a</sup>, Alexander Francke<sup>b</sup>, Mathias Harzhauser<sup>g</sup>, Torsten Hauffe<sup>a</sup>, Jens Holtvoeth<sup>h</sup>, Janna
- Just<sup>b</sup>, Melanie J. Leng<sup>i,j</sup>, Zlatko Levkov<sup>k</sup>, Kirsty Penkman<sup>l</sup>, Laura Sadori<sup>m</sup>, Alister Skinner<sup>n</sup>, Björn
- 6 Stelbrink<sup>a</sup>, Hendrik Vogel<sup>o</sup>, Frank Wesselingh<sup>p</sup>, Thomas Wonik<sup>q</sup>
- 7 a Department of Animal Ecology and Systematics, Justus Liebig University Giessen, Giessen, Germany
- 8 b Institute of Geology and Mineralogy, University of Cologne, Cologne, Germany
- 9 ° Collaborative Research Center 806 Our Way to Europe, University of Cologne, Cologne, Germany
- 10 d Research Unit Palaeontology and Limnology Group, Ghent University, Ghent, Belgium
- 11 <sup>e</sup> Museum für Naturkunde Leibniz Institute for Evolution and Biodiversity, Berlin, Germany
- 12 f Department of Earth Sciences, University of Geneva, Geneva, Switzerland
- 13 g Geological-Paleontological Department, Natural History Museum Vienna, Vienna, Austria
- <sup>h</sup> School of Chemistry, University of Bristol, Bristol, UK
- 15 Centre for Environmental Geochemistry, School of Geography, University of Nottingham, Nottingham, UK
- 16 JNERC Isotope Geosciences Facilities, British Geological Survey, Keyworth, Nottingham, UK
- 17 k Institute of Biology, University Ss Cyril and Methodius, Skopje, Macedonia
- <sup>1</sup> Department of Chemistry, University of York, York, UK
- 19 m Dipartimento di Biologia Ambientale, Università di Roma "La Sapienza", Rome, Italy
- <sup>n</sup> ACS Core Services, Edinburgh, UK
- 21 ° Institute of Geological Sciences and Oeschger Centre for Climate Change Research, University of Bern, Bern, Switzerland
- <sup>p</sup> National Museum of Natural History, Leiden, The Netherlands
- <sup>q</sup> Leibniz Institute for Applied Geophysics, Hannover, Germany
- 24 \* Corresponding author at: Department of Animal Ecology, Justus Liebig University, Heinrich-Buff-Ring 26 (IFZ), 35392
- 25 Giessen, Germany. Tel.: +49 641 99 25720. E-mail address: tom.wilke@allzool.bio.uni-giessen.de (T. Wilke).
- 26 Keywords: ancient lake; long-lived lake; deep drilling; evolutionary biology; methodology;
- 27 paleolimnology

- 28 1. Introduction
- 29 2. Data and methods
- 30 2.1. Geological data and methods
- 31 *2.1.1. Site selection and drilling strategies*
- 32 *2.1.2. Coring techniques and data recording*
- 33 2.1.3. Borehole logging
- 34 2.1.4. Sediment-core data
- 35 *2.1.5. Age-depth models*
- 36 *2.1.6. Stable isotopes*
- 37 2.2. Biological and paleontological data and methods
- 38 2.2.1. *Macrofossils*
- 39 2.2.2. *Microfossils*
- 40 2.2.3. Subsurface biosphere
- 41 2.2.4. Biomarkers
- 42 2.2.5. Ancient amino acids
- 43 2.2.6. *Ancient DNA*
- 44 2.3. Data accessibility and storage
- 45 3. Integrating geological and biological data
- 46 3.1. Paleolimnological reconstruction
- 47 3.3. Molecular dating
- 48 *3.4. Tracing character evolution*
- 49 3.2. Consequences of environmental change: A biological diversification perspective
- 50 4. Conclusions
- 51 Glossary
- 52 Acknowledgements
- 53 References

# ABSTRACT

Sedimentary sequences in ancient or long-lived lakes can reach several thousands of meters in
thickness and often provide an unrivalled perspective of the lake's regional climatic, environmental,
and biological history. Over the last few years, deep drilling projects in ancient lakes became
increasingly multi- and interdisciplinary, as, among others, seismological, sedimentological,
biogeochemical, climatic, environmental, paleontological, and evolutionary information can be
obtained from sediment cores. However, these multi- and interdisciplinary projects pose several
challenges. The scientists involved typically approach problems from different scientific perspectives
and backgrounds, and setting up the program requires clear communication and the alignment of
interests. One of the most challenging tasks, besides the actual drilling operation, is to link diverse
datasets with varying resolution, data quality, and age uncertainties to answer interdisciplinary
questions synthetically and coherently. These problems are especially relevant when secondary data,
i.e., datasets obtained independently of the drilling operation, are incorporated in analyses.
Nonetheless, the inclusion of secondary information, such as isotopic data from fossils found in
outcrops or genetic data from extant species, may help to achieve synthetic answers. Recent
technological and methodological advances in paleolimnology are likely to increase the possibilities of
integrating secondary information, e.g., through molecular dating of molecular phylogenies. Some of
the new approaches have started to revolutionize scientific drilling in ancient lakes, but at the same
time, they also add a new layer of complexity to the generation and analysis of sediment core data.
The enhanced opportunities presented by new scientific approaches to study the paleolimnological
history of these lakes, therefore, come at the expense of higher logistic, communication, and analytical
efforts. Here we review types of data that can be obtained in ancient lake drilling projects and the
analytical approaches that can be applied to empirically and statistically link diverse datasets for
creating an integrative perspective on geological and biological data. In doing so, we highlight
strengths and potential weaknesses of new methods and analyses, and provide recommendations for
future interdisciplinary deep drilling projects.

# 1. Introduction

The vast majority of the world's lakes has existed or will exist for up to a few ten thousand years
(e.g., Brooks, 1950). Primarily due to sediment infill, they become progressively shallower and
subsequently vanish. Ancient or long-lived lakes, on the contrary, exist for over100,000 years (100
ky), sometimes millions of years (My) (Brooks, 1950; Gorthner, 1994; Martens, 1997). They typically
occur in settings where sedimentation rates are low or balanced by subsidence (Cohen, 2012).
Accordingly, most of today's ancient lakes are oligotrophic and situated in active tectonic graben
settings or impact craters with low sediment supply from the catchment.
Because of the long-term availability of accommodation space (Jervey, 1998), sediment sequences
in ancient lakes can reach several hundreds to thousands of meters in thickness (e.g., Scholz et al.,
1993, 2011; Lindhorst et al., 2015). Lake deposits contain material that mostly derives from the lake
proper and the catchment area and, hence, provide an unparalleled perspective of the lake's history
through time (O'Sullivan, 2004). Combining the paleolimnological records from different lakes
permits to reconstruct continental and global environmental, and climatological histories. It is this
potential, captured in the often continuous lacustrine sedimentary archives, that has inspired several
deep drilling projects in ancient lakes (reviewed in Cohen, 2012; Fig. 1).
However, over the past decades, drilling operations became increasingly multidisciplinary, as data
bearing on physical, chemical, biochemical, and biological research questions can also be obtained
from sediment cores. Because of a wealth of new information, scientists from different fields, such as
sedimentology, climatology, geochemistry, paleolimnology, paleontology, biochemistry,
microbiology, evolutionary biology, physics, and modeling, currently aim to use ancient lakes as
paradigms to interactively look into natural phenomena from various angles, emphasizing the need for
truly interdisciplinary collaborations (sensu O'Sullivan, 2004; Birks and Birks, 2006).



**Fig. 1.** Map showing location of ancient lakes with a presumed age of > 1 My at which deep drilling has been done (Cohen, 2012; Russell and Bijaksana, 2012).

Multidisciplinary and interdisciplinary studies enable a more holistic approach to scientific problems, provide excellent opportunities for hypothesis-driven research, and are likely to have greater success in generating a widespread interest in the broader scientific community. However, these projects pose several challenges for the diverse science teams. The interests of the various groups involved need to be aligned; participants may lack the required knowledge of other disciplines; traditions and common practices may differ widely between disciplines. Finally, larger teams increase the challenge to communicate and coordinate efforts effectively. The various goals of individual teams call for compromises on several levels, such as drill site selection, subsampling strategies, and choice of analyses (see section 2.1.1.). Life-scientists are typically not familiar with drilling operations and often lack basic geological knowledge whereas earth-scientists may not be acquainted with biochemical or biological procedures. More practically, the difficulty arises that life-scientists do not know exactly how to retrieve the archives they hope to study, and that earth-scientists cannot evaluate applicability and performance of biological methods. Similar problems persist on smaller scales, and given the rapid advancement of many of the individual fields, specialists may even struggle with

methodological innovations in their field over the often year-long duration of deep drilling projects, involving the planning, the actual drilling campaign, and the interpretation of the final datasets. These issues are also relevant for core storage, which may affect geological and biological properties differently. Sedimentologists are typically acquainted with long-term changes in sediments after core retrieval, but others may draw erroneous conclusions when linking biological and geological data without accounting for potential contamination, drilling artifacts, decay processes, and other complications (see section 2.1.2.). In general, greater logistic, communicative, and administrative efforts are required with increasing complexity of interdisciplinary projects, and drilling methods may have to be optimized to guarantee the required data quality.

Perhaps the most challenging task, however, is to integrate the diverse datasets various teams collect from drilling cores. These datasets typically have differences in resolution, data quality, and dating uncertainty, but combining them is required to answer interdisciplinary questions. Whereas the physical linkage of information directly obtained from sediment cores is, in most cases, relatively straightforward due to the chronological constraints on the data, the challenge grows when primary data, i.e., data generated from sediment cores or in boreholes, are to be linked with external (secondary) data, i.e., data obtained independently of the drilling operation. Examples of secondary data sources include stable isotope information from fossils found in outcrops (see section 2.1.6.) or genetic information from extant species (see section 3.3.).

Here we review the types of geological and biological data that can be obtained from ancient lake drilling projects (section 2.) and the methods that can be used to analyze these data against the backdrop of the abovementioned practical and analytical challenges (section 3.). Acknowledging the increasing number of approaches and analyses that can be applied to drilling data, we narrow our focus on data and methods that have a high potential towards integrating geological and biological data and for hypothesis-testing related to interdisciplinary questions. We also provide a retrospect on how the actual drilling operation and conditions of sediment-core storage can affect data and subsequent multi- and interdisciplinary analyses. Although this review focusses on extant ancient lakes, some of the information given might also be applicable to lakes from the past and even young lakes.

Our aim is to provide scientists from various disciplines with a background to strengthen interdisciplinary approaches to ancient lake drilling projects. We thus explain data acquisition and analyses in broad terms and provide information as to the underlying fundamental principles that may be equally useful for earth and life scientists. Given this scope, we refrain from detailed discussions that are constrained to a specific field, nor do we provide a historic overview of drilling operations for which other reviews exist (Cohen, 2012).

As such, this review intends to encourage scientists from diverse disciplines to join scientific deep drilling projects, and to utilize these unique records of global change during the earth's history for understanding current and future changes on a planetary scale.

# 2. Data and methods

- 2.1. Geological data and methods
- 162 2.1.1. Site selection and drilling strategies

Careful consideration of the drill site(s) and the drilling strategy are a prerequisite to optimize the chances that the goals of a deep drilling project can be reached. Scientific objectives are the foremost criteria for the selection of drill sites and strategies, but financial and time constraints also have an distinct impact. The extensive infrastructure needed and the shipping of highly specialized gear are important cost factors of deep drilling (Fig. 2).



**Fig. 2.** Deep Lake Drilling System of DOSECC (USA) in operation at Lake Ohrid. In this case, the equipment had to be shipped from Salt Lake City (USA) to this inland lake on the Balkans (photo credits: T. Wilke).

Given a certain budget, the costs for logistics, including the transport of the drilling equipment to and from the lake and daily operational expenses (e.g., labor costs, fuel consumption, daily shuttle of drill team and cores), define the number of drilling days. Technical failures, weather delays, or lithologies that are challenging to drill are difficult to predict and may further reduce available drilling time. In contrast, unexpected drilling progress may provide the opportunity to drill deeper than anticipated or to add additional sites, addressing for example 2<sup>nd</sup> or 3<sup>rd</sup> order scientific objectives. For these reasons, a well-calculated budget, which includes sufficient contingency to cover unforeseen costs and/or delays, may significantly increase the chances for success. Finally, site selection may also be influenced by the time required for daily commutes of the drill teams to and from the drill site. Experience has shown that the one-way commute time should not exceed 1.5 h when working in 12 h shifts.

Most of the scientific criteria for site selection and drilling strategies are reviewed in Cohen (2012). Catchment characteristics, such as the location of inlets, providing terrigenous, clastic, and organic sediments to the basin, the bathymetry and surrounding topography, and the presence of undisturbed successions may affect site selection. However, bathymetry, catchment topography, and the location of inlets may have changed over time, especially in tectonic basins. Most commonly, the site selection is therefore based on data from reflection-seismic surveys, providing information about bathymetry and the

three-dimensional sub-bottom sediment structure, as well as the stability of sediments in target areas. For most scientific questions, areas with undisturbed sedimentation are preferred, but for others, such as the reconstruction of earthquake history, a focus on disturbed successions may be beneficial (e.g., Takemura et al., 2013). Moreover, most drilling campaigns focus on the depocenter of a lake. If biological questions are of interest, such a drilling strategy will almost certainly omit valuable information of the nearshore benthic communities where most of the biodiversity is concentrated (see also section 2.2.2). However, during initial lake phases or massive drops in lake level, shallow water species may have lived nearby the depocenter and thus be preserved in the old sediments just overlying the basement rock (e.g., Wagner et al., 2014a). Coring in shallower or littoral regions is facing other problems, such as obtaining discontinuous or incomplete records of biotic evolution, hydrological characteristics, and catchment processes. In these environments, sediments from the initial lake phase or low-level periods will be missing.

The drilling strategy also includes criteria, such as the number of drill sites, their priorities, or the number of holes per site needed for a composite core. As a general rule, the site with the highest scientific priority should be drilled first, as unforeseeable technical or weather issues may delay the coring progress. However, it may be advisable to start with a site of secondary priority, for example, if the sedimentary characteristics are poorly known or if the main drill site requires high logistic efforts. In many campaigns, the initially retrieved sediment cores have a poorer quality compared to cores drilled at later stages of the operation, because drill and science teams need to develop communication and drilling strategies (e.g., the choice of drill tools) suitable for the encountered lithologies. As core recovery in a single borehole can be as low as 10% (see also section 2.1.2.), parallel coring is needed to fill the gaps. Sometimes 3–4 holes are required to obtain 100% or close to 100% recovery at one site (resulting into a so-called composite core).

In some cases, the drilling strategy may need to be adapted to effectively address specific scientific questions or deviating lithological intervals. For example, in studies focusing on subsurface microbial activity, contamination by drilling fluids needs to be minimized and samples may need to be taken directly upon recovery of the cores (see section 2.2.3.). If the exact depth of the recovered sediments is not of highest priority, the hole of the first core drilled for subsurface biosphere studies can be used for

depth. This facilitates adaptation of drilling strategies for the subsequent holes and sites to be drilled.

In summary, several criteria affect site selection and drilling strategies. Because of the specifics of each lake, these criteria need to be balanced carefully based on the exact setting encountered. Meticulous preparation, including the collection of site-specific information, such as data on sediment structure from seismic surveys and lithological characteristics from pilot coring surveys may serve to construct a

drilling strategy that can then be evaluated against scientific objectives, budget, logistic requirements,

borehole logging (section 2.1.3.) and to obtain initial information about lithological characteristics at

and the available time.

#### 2.1.2. Coring techniques and data recording

The main lake coring tool is a piston-type corer, which allows penetration under hydraulic power into generally cohesive sediments of various aggregation up to a pre-determined length. This tool permits collection of the least 'contaminated' or 'disturbed' type of core as it is pushed into the formation ahead of any disturbance caused by the rotational drill bit and sediments are collected before they get into contact with drilling fluids. Before the actual drilling, the piston corer is sealed with a piston to avoid contamination of the drill string with surface lake water and cuttings or cavings, which may be in the borehole before and during the core collection, to enter the coring tube.

In soft to firm clays, sample recovery can be 100%. The slight under-pressure caused by the piston avoids shearing of sediment packages in front of the corer during penetration, but it leads to expansion of the core, particularly at its top and may promote degassing. In more granular sediments, compression rather than expansion is common due to grain packing. Moreover, as the drill string is frequently advanced to the next firing point by the length of recovery rather than the length of the core barrel, there can be overlap of 'strata' between two core runs, with the top of a subsequent sample consisting of cavings from the previous sample. It is not easy to completely clean the borehole in this type of sediment and the coarser and less cohesive it is, the more likely it will be that full recovery of the section will not fill the core barrel due to packing and dewatering occurring. Again, recalibration of any subsample depth with regard to the composite borehole log and marker horizons will ensure that correct depths for correlation with other scientific data results are achieved. Although the core length may not reflect the

full sampled length, the stratigraphic coverage typically will be complete and essentially free from other types of mechanical disturbance and fluid mixing. Therefore, piston cores allow for the best stratigraphic resolution of all drill-sampling method.

Other frequently used lake drilling tools are the extended nose corer and the alien corer. Both of those tools require a rotation while coring. The core is cut and collected into the core barrel in close proximity to the drill bit while it is operating and, hence, while fluid discharge is required to keep the drill bit cool and clear of cuttings. This makes it difficult to allow the core an undisturbed passage into the core barrel, and results in artifacts by the drilling and the use of drilling fluid. These artifacts depend also on the lithology of drilled sediments, but there may be mixing of drilling and formation fluids, or selected portions of the core may be washed away, and disturbance to the structure and stratigraphy of the core may also occur.

The extended nose corer is used when the material in the stratigraphic section is non-cohesive or friable but becomes too coarse or compacted to be able to operate a piston corer for any reasonable length into the subsurface. To use this corer, the sediment needs to be still soft or granular enough to allow extending a thin diamond bit nose ahead of the main bit and main fluid flush when progressing the hole. Ideally, the core will enter the extended bit section without too much interference or influence from the rotation and drilling fluid. If there is any movement of the drill string due to heave of the platform while drilling, then discs of core and cuttings may also occur and show up as bands in the core. Recovery is unlikely to reach 100% even under ideal conditions.

The alien or rotary core barrel is essentially a method of collecting cores from hard, cohesive sediments. It may selectively wash away material that is too soft or non-cohesive before it can be properly cut to enter the core barrel. It may also induce drilling fractures in otherwise good quality rock. There is always an interaction between the drilling and formation fluids as the core is being cut and collected. Recovery will range from poor (<10%) to excellent (100%), depending on lithology, weather conditions, and type of drill bit. However, good recovery does not equate to quality core for laboratory analyses given the earlier highlighted artifacts. The length of the recovered core may not be a good reflection of the length of the stratigraphic section cored. Harder material is most likely to be recovered while soft material can be crushed or washed away, thus reducing its occurrence in the recovered

stratigraphy. In these cases, composite borehole log interpretation, utilizing borehole geophysical and Multisensor Core Logger (MSCL) data, is important to indicate what sections are recovered and how they are to be placed in the actual stratigraphy. Stratigraphic resolution with this type of corer will be very good in hard materials but will quickly diminish where uncemented, friable, or non-cohesive sediments occur in the section. Subsamples of such cores, hence, need to be carefully extracted. In general, core portions used for bulk analyses should be disassembled and cleaned of foreign materials before use. If, in later years, bulk samples are made available for analyses by scientists that were no part of the drilling team, it is important that the core's full history is known, so that anomalous or unexpected results can be interpreted in the light of possible artifacts of the drilling, storage or preparation of the material. Detailed drilling and core interval logs should be held with the composite geological core log and identify, as a minimum, the type of drilling and coring tools used, and details of any drilling mud/fluid utilized. The latter information is important to eliminate geochemical anomalies in scientific results. For example, contact of long-deposited sediments with current lake water may leave a signature in the stored core. Although the drilling mud will not directly affect fossil material (sections 2.2.1., 2.2.2.), unless there are secondary reactions during storage, it may affect microbial activity, metabolites, and decay products as some types of drilling mud contain guar, which is a food source. For microbiological studies (see section 2.2.3.), tracers used to detect 'contamination' need to be documented. Moreover, if microspheres were utilized, they may still be present in some samples. Subsamples of sediment cores from scientific drilling projects are increasingly being used for multidisciplinary studies in a much wider scientific aspect than that of the original project and thus particular emphasis should be placed on understanding the circumstances in which the original data were collected and records were archived (for a review see Cohen, 2012). Any subsample from a core section needs to have the depth of the core section as an unmistakable criterion, as correlation depths derived from the correlation of cores from parallel holes (so-called core composites) may change with results

from ongoing measurements (e.g., high resolution logging). Ideally, these core composites are

recalibrated to borehole logging data prepared from a number of boreholes at the same site. However,

significant marker horizons (e.g., tephra deposits), being used as the correlation basis for the composite

272

273

274

275

276

277

278

279

280

281

282

283

284

285

286

287

288

289

290

291

292

293

294

295

296

297

298

299

borehole log are not always available.

Storage in controlled and cool temperatures will minimize moisture loss, bacterial activity (see section 2.2.3.) and ancient DNA decay (see section 2.2.6.), and allow physical property measurements to be extended by a few months. Cooler temperatures will also slow down any secondary chemical reactions or existing core alteration.

Drilling operation and coring methodology define initial core quality and determine the degree of physical or chemical 'contamination' that may be anticipated. Archiving and storage imprints, further characteristics on the core, and accurate subsampling interpretation require a full tracking record of the core from collection to interpretation with subsample positions clearly archived in relation to the final composite borehole log. These logs should also show where subsamples have been taken from and regularly updated as new information is generated.

# 2.1.3. Borehole logging

Borehole logging is the process of measuring physical, chemical, and structural properties of penetrated geological formations via tools that are lowered into a borehole on a wireline cable. It provides *in situ* information about the physical properties of the rock or sediment strata and groundwater. Borehole logs deliver a continuous record that provides information on the lithological changes with a precision of decimeters to a few centimeters. Since it allows depicting actual depth and petrophysical characteristics, information from borehole logging is often used in combination with seismic reflection data to construct geological models. In addition, the combination of downhole logging data and petrophysical datasets from several drill holes and cores from the same site are essential to construct a composite lithological log. More recent applications include the derivation of paleoclimatic indicators and cyclostratigraphic analyses.

The main components of logging equipment are a surface unit, winch, cable, and logging tools equipped with variable detectors and/or sensors. The surface unit is used to control the measurements, including the movement of the tool in the borehole. It also provides the energy supply to the tool and records, displays, and stores the data generated in the borehole. The depth of the measurement in the borehole is independently recorded by a gauge on the winch. To allow depth correlation between all logging runs, each tool is equipped with a gamma ray sensor, which records the formation's natural

gamma radioactivity caused by its occurring contents of uranium (U), thorium (Th), and potassium (K).

A number of tools have been developed over the recent decades that maximize the number of physical parameters that can be measured in slim boreholes. The equipment, field application, and analytical methods have been described by, e.g., Ellis and Singer (2007) and Rider and Kennedy (2011). The most important tools/physical aspects of borehole logging in a lake drilling project are spectral gamma ray (natural gamma ray plus contents of U, Th, and K), magnetic susceptibility, resistivity, acoustic velocity, vertical seismic profiling (VSP), dipmeter, and caliper (borehole diameter and orientation). Furthermore, tools that register the density, neutron porosity, and the content of a selection of geochemical elements of the drilled formations are available. These tools emit ionizing radiation and contain either radioactive sources or neutron accelerators. The regulations for the import and export of these tools are complex and differ from country to country, which regularly limits their use in ancient lake drilling projects. Tools based on optical methods like video cameras or optical televiewers exist as well, but they cannot usually be operated in lake drillings because the drilling fluids are not translucent.

The various downhole logging methods together with a sensor configuration adapted to the measurement conditions is used to obtain data from a limited, irregular rock volume. The vertical and radial extent of this volume is influenced by the borehole diameter, the physical properties of the content of the borehole, the ratio of the borehole diameter to the diameter of the tool, the position of the tool in the borehole, and the design of the tool (detector size, electrode spacing, transmitter-receiver spacing, radioactive source-detector spacing). Thus, each tool has a characteristic depth resolution and an average radial depth of investigation under the given conditions.

The logistical effort involved with transport and installing logging equipment at the drill site can be high, particularly when the gear has to be transported to a floating drilling barge. These barges are typically not equipped with heave compensation, so that logging operations need to be conducted during appropriate weather conditions. Final decisions about holes to be logged during or at the end of drilling operations can change quickly and are dependent on the overall progress of the drilling operation.

Downhole logging measurements in ancient lake drilling projects are typically made in unconsolidated sediments. Due to the specific sensor requirements, most physical parameters have to be measured in an open hole. To reduce the impact of potential borehole wall collapses, logging is

performed in borehole sections. Their number and individual length (down to 30 m) need to be defined in close cooperation with the drilling supervisor and leads to a significant prolongation of the logging time. The logging speed depends on the tools/sensors used, and has a large influence on the quality of the data. Typical logging speeds are between 60 m h<sup>-1</sup> and 600 m h<sup>-1</sup>. The sampling interval also influences data quality. It is typically 5–10 cm, with a vertical resolution of about 20 cm.

The quality of the borehole logs are dependent on the measurement conditions and the depth resolution of the tool. The conditions of logging are determined primarily by the borehole geometry, the physical properties of the drilling fluid (density, electrical resistivity, pH, neutron braking, and absorption properties), and the properties and size of the flushed and invaded zone. Borehole logging is thus an important and versatile tool in ancient lake drilling projects and applications include:

- i) Lithological classification of the strata penetrated by a borehole.
- Characteristic physical rock parameters, especially when combined, can be used to determine or confirm the lithology of the rocks or sediment successions. The most useful parameters for this are gamma radiation, magnetic susceptibility, resistivity, acoustic velocity, and caliper.
  - ii) Site-to-site/hole-to-hole correlation of lithological units.
  - Correlation of lithological units are crucial for obtaining core-composites and for linking stratigraphic positions across boreholes (see section 2.1.2.). Best suitable are gamma-radiation and magnetic susceptibility. Furthermore, magnetic susceptibility data has the potential for identifying tephra layers that are important chronostratigraphic marker horizons in sediment successions.
  - iii) Paleoenvironmental/paleoclimatic reconstructions.
- Paleoclimatic indicators were derived from physical properties of the sediments from lakes

  El'gygytgyn (Nowaczyk et al., 2013), Van (Baumgarten and Wonik, 2014), and Ohrid (Baumgarten

  et al., 2015). Sediment records from these lakes display strong shifts in physical and chemical

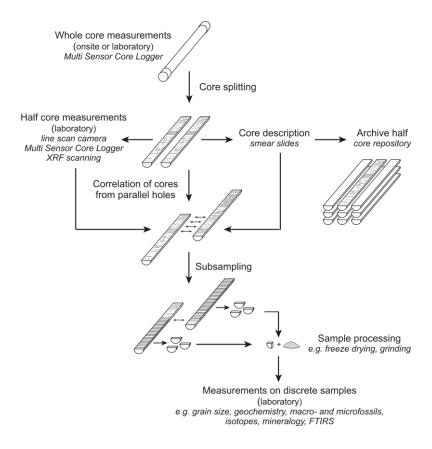
  properties with depth that are tied to different environmental/climatic states.
  - iv) Cyclostratigraphic analyses.

Contrasting physical properties and therefore changes in the sediment characteristics can trigger cyclic changes in the logging data. Cyclostratigraphic analyses in lakes based on physical parameters from cores and/or boreholes were conducted by Nowaczyk et al. (2013), Baumgarten and Wonik

(2014), and Baumgarten et al. (2015). Under favorable sedimentation conditions, results from 383 cyclostratigraphic analyses based on downhole logging data even allow estimates of varying 384 385 sedimentation rates and establishment of reliable age-depth relationships (see section 2.1.4.). 386 v) Time-depth conversions. 387 Measurements of acoustic velocities in boreholes are useful for the interpretation of shipborne 388 seismic reflection surveys. Therefore, for the geological modeling based on seismic data, downhole 389 logs (acoustic velocity and VSP) can provide essential information necessary to develop time-depth 390 conversions for seismic datasets. 391 vi) Inference of structural/tectonic features. 392 Important information needed for tectonic and structural geology investigations include the dip angle, 393 strike direction, and angle of formations. These parameters can be inferred in the borehole using a 394 dipmeter tool. Layers with thicknesses as small as 1–2 cm can be detected. 395 vii) Hydrogeological and geotechnical parameters (e.g., clay content, porosity). Data registered from the acoustic velocity logging tool can be used to determine porosity. 396 397 Assumptions about the lithology and fluid properties based on local knowledge or other 398 measurements have to be made to estimate porosity. Spectral gamma ray logs may help to distinguish between different clayey sediments based on their U, Th, and K content. Acoustic velocity logs via 399 400 the compression modulus provide indirect information about the storage coefficient of the rock or 401 sediment successions. 402 Due to technical difficulties, micro-resistivity imagers and nuclear magnetic resonance (NMR) 403 equipment have not been applied in slim boreholes so far (for details of the methods see, e.g., Kenyon, 404 1997; Coates et al., 1999; Dunn et al., 2002). With the former method, detailed, high-resolution spatial 405 data providing structural and textural information can be obtained from the measurement of resistivity 406 with a large number of electrodes (Lovell and Parkinson, 2002). Using a NMR tool, a real time 407 permeability log may be possible. Also, the application of interpretative methods for hydrocarbon exploration and basement rock data (e.g., multivariate statistics) to ancient lake drilling projects can 408 provide further possibilities to combine geophysical data from boreholes with other geophysical and 409 geochemical datasets towards more holistic analyses in the future. 410

#### 2.1.4. Sediment-core data

Standard measurements on sediment cores can be separated into those conducted on whole core sections, on split core surfaces, and on discrete samples (Fig. 3).



**Fig. 3.** Generalized scheme of core processing for basic sedimentological analyses. Individual steps and analytical methods may vary across projects.

Whole core measurements are typically performed just after drilling on site and/or shortly before core opening in the laboratory. For these purposes, so-called multi-sensor core loggers (MSCL), which can be described as a logging bench unit, are commonly used. MSCL systems allow stepwise measurements of geophysical parameters at centimeter resolution and are commonly equipped with variable sensors/detection systems for magnetic susceptibility, gamma ray density (GRAPE), P-wave velocity, natural gamma spectroscopy, and resistivity (e.g., Weber et al., 1997). These datasets provide a first, rough overview about changes in sediment composition (density, detrital/magnetic mineral content, U-, Th-, K-concentrations) before the cores are opened and sediments are exposed to the atmosphere. They

are useful to establish hole-to-hole correlations, to identify gaps in the core recovery, and to assist adjusting the drilling strategy. P-wave velocity data are needed to establish time/depth conversions for acoustic and seismic reflection datasets, thus allowing for more sophisticated interpretations of seismic units and their correspondence to changes in lithology. Furthermore, obtaining these whole core measurements is a prerequisite for geomicrobiological sampling (see also section 2.2.4.), which needs to be undertaken in the field shortly after core recovery and consumes entire core sections. Hence, if geomicrobiological datasets need to be tied to a stratigraphy/chronology or compared to other analyses obtained on overlapping intervals later on, this can only be achieved using whole core MSCL datasets. MSCL datasets can be biased by cracks in the sediments due to gas expansion or by incompletely filled liners, such as is common when using rotational drilling tools (see section 2.1.2.). Macroscopic lithological core descriptions on split core surfaces, supported by microscopic smear slide analyses of major biogenic and minerogenic sediment components, are used to define major lithologic (i.e., pelagic sediments, mass wasting deposits, tephra layers) and sedimentary/stratigraphic units. This information is not only important to determine changes in the depositional environment but also allows more targeted lithotype-specific subsampling strategies to be developed. Detailed and spatially highly resolved (down to 0.2 mm) geochemical analyses on split core surfaces can be performed using X-Ray Fluorescence (XRF) core-scanners. Newer systems allow the analysis of major and minor elements heavier than Al at high precision and permit, besides inference of relative changes in concentration, also quantification upon calibration (e.g., Russell et al., 2014). Relative changes in intensities as well as ratios of specific elements are useful indicators for changes in sediment composition (e.g., Melles et al., 2012), sediment provenance (e.g., Kylander et al., 2013), redox conditions (e.g., Naeher et al., 2013; Costa et al., 2015), diagenetic overprinting, grainsize/depositional processes (e.g., Bloemsma et al., 2012; Francke et al., 2016), and to identify the occurrence of tephra or cryptotephra layers (e.g., Vogel et al., 2010a). The quality of the data depends on the analytical time and on several sedimentological characteristics, such as surface smoothness, water content, or grain size distribution. XRF scanning of marine and lacustrine core sequences has become a standard method to obtain a rapid, spatially highly resolved overview of changes in element composition, but the method is time consuming at high resolutions. Requiring an analysis time of up to several hours per meter sediment

428

429

430

431

432

433

434

435

436

437

438

439

440

441

442

443

444

445

446

447

448

449

450

451

452

453

454

455

core, the scanning of several sediment sequences from one site with a total length of hundreds of meters may take several weeks. Moreover, due to the high scanning resolution, the amount of data produced is immense and often requires smoothing or filtering in order to facilitate the identification of major trends of element variation in sediment cores and to reduce background noise. Therefore, careful selection of the resolution based on other data, e.g., reduction of resolution if a section of sediments appears homogeneous, for example, due to bioturbation or mass movement processes, can significantly reduce measurement time and facilitate data handling.

Analytical methods on discrete samples comprise a broad range of granulometric, geochemical, and biological methods. Much variation exists in the amount of preparation and time that are required to apply individual methods, e.g., sample preparation or identification of micro- and macrofossils can be very time consuming. Significant differences also exist in the required amount of sediment needed to perform each analysis. Some geochemical methods require only a few milligrams of powdered material, but others, such as paleontological studies may need several grams of sediment or more. Both labor-intensity and availability of material affect the sampling resolution, with the separation between subsequent samples usually varying from one centimeter to several decimeters.

Granulometric analyses are used to obtain information on sediment transport history and energy (fluvial, aeolian, pelagic, gravity driven). The measurement of grain-size distributions can be done relatively fast with a laser particle size analyzer for sand- to clay-sized fractions, as are common in lacustrine sediments. However, sample preparation is necessary to extract information on transport and depositional processes unbiased by autochthonously derived sediment components. Sample preparation can be labor-intensive if removal of organic matter, carbonates (authigenic, biogenic), biogenic silica from diatoms, phytoliths, or sponge spicules is required. Standard geochemical analyses often comprise the measurement of total organic carbon (TOC), total inorganic carbon (TIC), total nitrogen (TN), total sulphur (TS), and require only relatively low amounts of powdered material. TOC and TN concentrations are useful indicators that provide estimates on changes in intralacustrine productivity (e.g., Wagner et al., 2009; Vogel et al., 2010b) and/or changes in the supply of terrestrial organic matter (e.g., Meyers, 2003). However, TOC and TN concentrations in the sediment are not only influenced by their initial fluxes but also by the degree of post-burial remineralization, which in most settings is

controlled by lake-mixis and the availability of oxygen in the hypolimnion and top sediments (e.g., Melles et al., 2007). TIC concentrations are a measure of the amount of carbonate, which can be present in biogenic, endogenic, detrital, and/or authigenic form in lacustrine sediments. Calcite and aragonite (both CaCO<sub>3</sub>) are the predominant carbonate phases in most freshwater settings and changes in their concentrations are usually driven by temperature, productivity, and hydrological variations (e.g., Kelts and Talbot, 1990; Wick et al., 2003; Wagner et al., 2009; Vogel et al., 2010b). However, other carbonate phases, such as siderite (FeCO<sub>3</sub>), dolomite (CaMg(CO<sub>3</sub>)<sub>2</sub>), and/or ankerite (Ca(MgFeMn)(CO<sub>3</sub>)<sub>2</sub>), can also be present in certain settings (e.g., De Decker and Last, 1988; Stevens et al., 2012; Lacey et al., 2015). Moreover, the measurement of isotopes, such as carbon or oxygen isotopes (see section 2.1.6.), require relatively small quantities of sediment if the concentration of biomineralized carbon or oxygen is sufficient.

A new analytical method that has been applied in recent deep drilling projects for the analysis of discrete samples is Fourier Transformed Infrared Spectroscopy (FTIRS). FTIRS is a relatively fast and cost efficient method, which requires small sample amounts and can be used to infer absolute concentrations of biogenic silica (bSi), carbonate (TIC), and organic matter (TOC) with a single measurement (Vogel et al., 2008; Meyer-Jacob et al., 2014a). The low processing time might be important for the continuous analysis of long drilling sequences (e.g., Meyer-Jacob et al., 2014b) and for high-resolution studies of specific time slices in these sediment records (e.g., Cunningham et al., 2013). Further applications of FTIRS involve the determination of relative changes in the abundance of different carbonate phases (Lacey et al., 2016).

Overall, the combination of information from individual proxies and future progress in the development of analytical methods as well as scanning and logging techniques will significantly help to improve the study of environmental changes from sedimentary records in ancient lakes.

#### 2.1.5. Age-depth models

Creating a reliable and robust chronological framework is fundamental for drilling studies across disciplines and, hence, also for the synthesized interpretation of paleoenvironmental, climatological, and biological data. Age-depth relationships in non-marine records are commonly established by combining

absolute chronological information from radiometric and magnetic dating methods, and from varve counting with chronostratigraphic information derived from comparisons of a proxy response to a reference record (e.g., Nowaczyk et al., 2013; Stockhecke et al., 2014; Francke et al., 2016). Similar to dendrochronology (tree ring counting), varve counting provides robust age-depth control points as varves consist of thin (millimeter scale), characteristic seasonal summer and winter deposits (so-called laminea). However, the preservation of varves in lacustrine sediments may depend on several factors, such as the absence of sediment-dwelling organisms or the presence of anoxic bottom water conditions.

Obtaining absolute ages from radiometric dating techniques (Table 1) or techniques that utilize radiometrically induced lattice effects in certain mineral phases requires the presence of suitable/datable materials in the studied sediment sequence (reviewed in Bradley, 2014). In addition, the different dating methods cover different time ranges. Consequently, various radiometric dating techniques are typically

methods cover different time ranges. Consequently, various radiometric dating techniques are typically used in combination and choices depend on the age range covered in a core, the anticipated/estimated age of a specific dating point, and the presence of suitable materials. Whereas the relative error of some of these techniques is small, absolute uncertainties increase in the deeper sediment record and obtained dates can be biased by a variety of physical and chemical effects. Nevertheless, dates from radiometric methods provide the most precise chronological tie points, and are therefore introduced as 1<sup>st</sup> order constraints in age-depth calculations.

**Table 1**Selected absolute dating techniques for sediment cores. ESR = Electron Spin Resonance; OSL = Optically Stimulated Luminescence. <sup>10</sup>Be refers to burial dating.

	<sup>14</sup> C	Ar/Ar	U/Th	U/Pb	OSL	ESR	$^{10}$ Be
Material	Organic matter/ carbonate fossils	Volcanic glass	Endogenic/ authigenic carbonates	Endogenic/ authigenic carbonates	Quartz/ feldspar	Carbonates	Quartz
Age range (My)	0-0.05	~0.01–4,600	0-0.5	1–4,600	0.001-0.2	0.001-0.2	~0.01–4
Precision (%)	1–5	5	1	0.1–1	~10	~10	10–20

Additional 1<sup>st</sup> order constraints can be obtained by correlating the chemical composition of tephra

layers to the volcanic eruption of which the age is known or to tephra layers with identical composition found in other, well-dated sediment sequences (e.g., Wulf et al., 2008; Sulpizio et al., 2010; Vogel et al., 2010a; Leicher et al., 2015). However, an unequivocal correlation of tephra layers to known eruptions based on their chemical composition is, due to the often encountered similarity in glass shard chemistry of ejectas from different eruptions, not always straightforward. In recent studies, these limitations have been partly overcome by additional measurement of the trace element and isotope chemistry of glass shards (e.g., Sulpizio et al., 2013; Insinga et al., 2014; Albert et al., 2015; Tomlinson et al., 2015). Further independent age control can be provided by paleomagnetic data. Polarity reversals and excursions of the earth's magnetic field are common in the geological record (Merrill et al., 2006). Moreover, the intensity and vector (secular variation) of the Earth's Magnetic Field varies within magnetic chrons. As magnetic particles will be aligned during and after settling on the lake floor, their orientation in the sediment core depends on the direction and strength of the ambient magnetic field during or shortly after deposition (depositional remnant magnetization, DRM). Alignment of particles during deposition is, however, not always an instantaneous process and different factors, such as the lock-in depth of DRM (i.e., the sediment depth where magnetic particles are aligned to the ambient magnetic field, important for sedimentation rates of <10 cm ky<sup>-1</sup>; Roberts and Winklhofer, 2004) and early diagenetic formation of ferrimagnetic minerals (important in low oxygen environments) should be considered (see Tauxe, 1993; Roberts et al., 2013 for more details). Age information from well-dated, paleomagnetic reference records can be transferred to the analyzed sediment sequence, if similar magnetic features were identified (Peck et al., 1996; Frank et al., 2002; Nowaczyk et al., 2013). A number of magnetic reversals and excursions have been dated using absolute radiometric dating methods (Laj and Channel, 2009 and references therein). This is, however, not yet the case for the entirety of these events in the geological history. In some cases, the chronology of the paleomagnetic reference records is based on synchronization of marine benthic oxygen isotope data of either individual or stacked records with orbital parameters, standard oxygen isotope stacks (SPECMAP and LR04), or ice-core records (GISP2). Where absolute age control of paleomagnetic events based on radiometric methods is absent, ages derived from magnetostratigraphy should not be regarded as absolute age control points. Downhole magnetostratigraphic measurements can be performed even with logging-while-drilling

535

536

537

538

539

540

541

542

543

544

545

546

547

548

549

550

551

552

553

554

555

556

557

558

559

560

561

562

tools, such as the geological high-resolution magnetic tool (GHMT), which is based on high-precision measurements of the total magnetic field and the susceptibility field with a magnetometer. Combining these two measurements with the Earth's total magnetic field at the surface close to the borehole allows deriving *in situ* remnant magnetizations of the drilled sedimentary units (Luthi, 2001; Paulissen et al., 2011).

Correlation of a proxy response measured in a sediment record to local insolation or to the global benthic foraminifera oxygen isotope stack LR04 (Lisiecki and Raymo, 2005), which primarily displays ice-volume/sea-level changes during the Quaternary, is a chronostratigraphic method that is often used to refine age-models when independent age control points are sparse. At Lake Ohrid, for example, variations in the length of local insolation during summer and winter trigger changes in the primary productivity and mixing in the lake (Francke et al., 2016). These variations affect the TOC content of Lake Ohrid's sediments, which allow tuning the total organic carbon concentrations with the Earth's orbital parameters (i.e., local summer insolation and winter season length). At Lake El'gygytgyn, various stratigraphic parameters, which are related to the redox conditions at the lake floor and to the climatic conditions in the surroundings of the lake, show variation synchronous with the northern hemisphere insolation and the global benthic isotope stack LR04 (Nowaczyk et al., 2013).

Tuning of a proxy response against reference records requires a thorough understanding of the processes that shape the proxy response to interpret possible leads and lags compared to the reference dataset (Prokopenko et al., 2006). This is particularly important in lake studies as proxy/forcing relationships are strongly dependent on site characteristics. Ideally, leads and lags between proxy responses and reference records should be tested on horizons for which absolute time markers are available in both the studied and reference records. Zanchetta et al. (2015) showed that tuning against an absolutely-dated reference record from the vicinity of the study site can improve the understanding of a proxy response compared to insolation and ice-volume reference records. Furthermore, this approach may enable the identification of the synchronicity or asynchronicity of climate events compared to the reference records and other, absolutely-dated regional records. The feasibility of such endeavors, however, depends on the availability of suitable reference records in the region.

Chronological constraints adopted from tuning against a reference record comprise two potential

errors: Uncertainties introduced by the tuning and the uncertainty of the age model of the reference record. Therefore, these tie points are not independent and introduced as  $2^{nd}$  order constraints (e.g., Nowaczyk et al., 2013; Francke et al., 2016). For example, the chronology of the global benthic isotope stack LR04, which is frequently used as reference record (see above), comprises uncertainties in a range of  $\pm$  4–40 ky for a timeframe of 0–5.3 My, as the age model of LR04 is based on tuning the benthic isotope data to the 21 June insolation at 65°N (Lisiecki and Raymo, 2005). For records younger than 1 My (a relevant range for most lake sediment studies), the error of LR04 is estimated close to  $\pm$  4 ky.

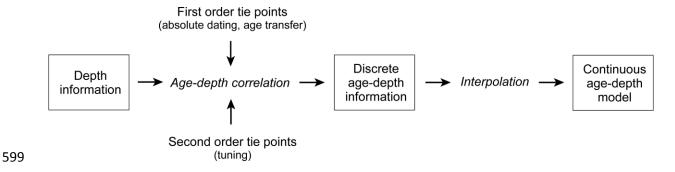


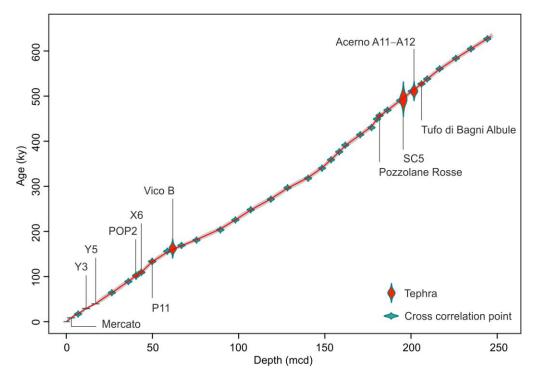
Fig. 4. Flow chart illustrating the required steps to establish an age-depth model.

Once a sufficient number of data points have been obtained via the outlined methods, a quantitative age-depth model can be calculated by interpolation between the individual age control points (Fig. 4). For this purpose, various interpolation methods, such as linear interpolation, linear regression, polymodal interpolation, or smooth spline interpolation, can be used. Considering the sedimentological characteristics, expected sedimentation rates, and other stratigraphic information, including the position of event layers (mass wasting deposits, tephra layers) and hiatuses forms the basis for deciding which interpolation method is most appropriate. Linear interpolation implies abrupt changes in the sedimentation rate at each age control point (cf. Blaauw, 2010; Blaauw and Christen, 2011), which, in most cases, is not supported by the lithological characteristics and stratigraphic information from the studied sediment succession. Polymodal or smooth spline interpolation methods calculate more gradual changes of sedimentation rates and are often more suitable for age-depth modeling. Non-linear changes in sedimentation rates between two age points are incorporated in new age-depth modeling software, e.g. Bacon v2.2 (Blaauw and Christen, 2011), which has been applied only recently for age-depth modeling

on long lacustrine sediment sequences (e.g., Shanahan et al., 2013; Francke et al., 2016). It uses

Bayesian statistics and Markov Chain Monte Carlo iterations to infer the accumulation history based on
a priori assumptions about the sedimentation rate and its variability over geological time (Fig. 5).

Another advantage of this approach is that uncertainties of tuning and independent age points can
directly be included into the age-depth modeling (Fig. 5).



**Fig. 5.** Age model of the DEEP site sediment sequence from Lake Ohrid (Macedonia, Albania) down to 247.8 meter composite depth (mcd) corresponding to an age of 637 ky. Modified from Francke et al. (2016).

In summary, age-depth models, which reveal the relationship between increasing sediment depth and age (Fig. 5), are a prerequisite to integrate and interpret biological and geological data. However, as each dating technique has its specific limitations, their respective uncertainties should be considered during age-depth calculations (Blaauw and Heegaard, 2012).

#### 2.1.6. Stable isotopes

The analysis of stable isotope ratios in mineralized components from lake sediments (Leng and Marshall, 2004), are well established in paleoclimatology, paleolimnology, and limnogeology since the early work of McCrea (1950) and Urey et al. (1951). Stable isotopes (in particular  $\delta^{18}$ O and  $\delta^{13}$ C; Leng

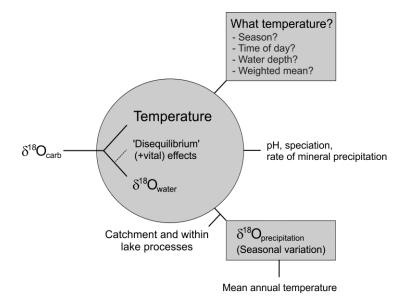
and Marshall, 2004) are incorporated into a number of different components that precipitate or grow in lake waters and subsequently get deposited within the sediments, for example shelly materials, fine grained calcium carbonate crystals (a chemical precipitate called endogenic carbonate), and diatoms (siliceous algae, see also section 2.2.2.). Paleoclimate studies commonly use changes in the isotope compositions throughout the sediment succession to infer changes in either temperature ( $\delta^{18}$ O) or the isotopic composition of lake water ( $\delta^{18}$ O/ $\delta^{13}$ C). With  $\delta^{18}$ O, the latter could be a function of changes in/or at the source of water to the lake (changes in moisture source) or the precipitation/evaporation balance. By looking at changes in  $\delta^{18}$ O through time, and depending on the characteristics of the lake in question, it is possible to reconstruct an aspect of paleoclimate for a particular location. With  $\delta^{13}$ C, changes are usually ascribed to the source of the dissolved carbon ion or changes in productivity of the aquatic plants and phytoplankton, which preferentially utilize  $^{12}$ C (Leng and Marshall, 2004).

In ancient lakes, where the isotope composition of the lake water has been demonstrated to reflect mean annual precipitation, it has been shown that a signal of climate change can be determined from the analysis of biogenic calcite from the shells of benthic ostracods, which live below the thermocline and are thus not affected by seasonal shifts in temperature or evaporation. For endorheic lakes, the isotopic composition of the carbonate has been shown to reflect lake-level, most significantly between glacial-interglacial cycles. In Lake Ohrid, for example, these cycles suggest that the lake has been subject to hydroclimate fluctuations on orbital and millennial timescales (Lacey et al., 2016).

Despite an increase in the application of stable isotope techniques in paleolimnology, interpreting stable isotope results can be challenging. These challenges may be general or specific to a core, lake, or basin. The vast majority of studies focus on oxygen isotopes because their interpretation can be linked directly or indirectly to climate change. Factors that have an influence on the oxygen isotope composition of the lake water ( $\delta^{18}O_{lakewater}$ ) are given in Fig. 6. The oxygen isotope composition of water in hydrologically open lakes ( $\delta^{18}O_{water}$ ) will dominantly reflect the isotopic composition of the precipitation received by the lake ( $\delta^{18}O_{precipitation}$  or  $\delta p$ ). Many studies have shown that the  $\delta^{18}O$  signature of mean annual precipitation varies globally between regions and covariation in  $\delta p$  (and  $\delta D$ ) defines a global meteoric water line (Craig, 1961). Outside the tropics, where 'amount' effects (relating to intense

precipitation events) are common, and  $\delta p$  varies systematically with mean annual temperature (Clark and Fritz, 1997; http://isohis.iaea.org/GNIP),  $\delta p$  thus broadly correlates with latitude and altitude of a site (Bowen and Wilkinson, 2002 and references therein). The global relationship between changes in  $\delta p$  with temperature is referred to as the 'Dansgaard relationship' (after Dansgaard, 1964).





**Fig. 6.** Overview of factors that can influence the isotope composition of a lacustrine carbonate or biogenic silica  $(\delta^{18}O)$ . For equilibrium mineral precipitation, the oxygen isotope composition of the mineral is controlled only by the temperature and by the isotope composition of the lake water from which the mineral precipitated. If a mineral is precipitated in isotope equilibrium, paleotemperature equations can be used to estimate past temperatures and their changes. Other factors, such as pH, mineral speciation, and rates of mineral precipitation, may affect the fractionation relationship. (From Leng and Marshall, 2004).

In many lacustrine environments it cannot be assumed that either the modern or past  $\delta^{18}O_{lakewater}$ , reflect that of mean annual precipitation. The residence time of water in the lake and modification of water compositions by catchment and lake processes are particularly important to consider as evaporation will affect the water composition. The size of a lake in comparison to its catchment is important because the isotope composition of rain and snowfall are very variable on short time scales: A lake therefore needs to be big enough and well enough mixed for its isotope composition to 'average out' the short-term variation and reflect mean annual precipitation. The greatest degree of variation in the isotope composition of rainfall occurs on the time scale of hours to days. Seasonal variation in

precipitation is likely to be much more significant in small, short residence time lakes as these tend to have  $\delta^{18}O_{water}$  values that are regularly displaced by later precipitation. However, if the inference of intraseasonal fluctuations is of interest, growth increments analyses of the isotope composition of molluscan shells will often provide intraseasonal information (Kaandorp et al., 2005; Taft et al., 2012; Leng and Lewis, 2014).

At temperate latitudes, monthly mean rainfall  $\delta^{18}O$  typically have an overall range of 2–8‰. The range increases with continentality of the site. At such sites, winter rainfall has significantly more negative  $\delta^{18}O$  than its summer equivalent. If a lake is very small in relation to its catchment (with residence times of < 1 year), winter rainfall will be physically displaced by summer rainfall and thus  $\delta^{18}O_{water}$  will be influenced by seasonal variation. Therefore, deep ancient lakes with their long water residence time are particularly useful for isotope studies. The precise isotope composition of lake water at any time will depend on the amount of rain in the different seasons and the degree of mixing of winter and summer rainfall. Even in lakes with relatively long overall residence times, surface waters may have isotope compositions that reflect summer rainfall rather than mean annual precipitation if the waters become stratified.

The  $\delta^{18}$ O of components within lake sediments contain information on temperature, and there are many empirically derived 'paleotemperature equations'. During equilibrium precipitation, carbonates for example, have  $\delta^{18}$ O compositions that decrease by about 0.24‰ for each 1°C increase in temperature (Craig, 1965). There is a number of paleotemperature equations for the equilibrium precipitation. For example, Kim and O'Neil (1997) proposed an equilibrium fractionation relationship, which was reordered by Leng and Marshall (2004). Assuming that equilibrium precipitation has occurred, the interpretation of oxygen isotope data in terms of paleotemperatures requires an understanding of two processes that have opposing effects on the composition of a carbonate or silicate precipitate. At intermediate and high latitudes, the oxygen isotope composition of mean annual precipitation correlates directly with change in temperature with a gradient of approximately +0.6‰ °C-¹ (Dansgaard, 1964). Opposing this effect from being transferred directly into the sediment record, the equilibrium isotope fractionation between carbonate and water has a gradient of around -0.24‰ °C-¹. For many lake records,

the carbonate response to temperature will be dominated by the change in the isotope composition of precipitation and effectively 'damped' by the opposing effect of mineral-water fractionation. In this case, the measured carbonate values will covary with temperature – with an increase of  $\sim 0.36\%$  °C<sup>-1</sup> (Eicher and Siegenthaler, 1976). This is reasonable for the paleoclimatic interpretation of many lakes but it implicitly assumes that  $\delta p/dT$  always changes according to the Dansgaard relationship. Evaporation has a major influence on the oxygen isotope composition of any standing water body. For closed (terminal) lakes, where water loss is mainly through evaporation, lake waters tend to have high  $\delta^{18}$ O (Fig. 6). Measured  $\delta^{18}$ O (and  $\delta$ D) values are always higher than those of average precipitation as the lighter isotopes of <sup>16</sup>O and (<sup>1</sup>H) are preferentially lost to evaporation. Isotope records from such lakes show large swings in composition as the ratio of the amount of precipitation to evaporation (P/E) change with climate. Any interpretation of the isotope records from a lake must take into account the hydrology of the lake and likely changes in hydrology that may have occurred in the past. Endogenic carbonates are still the most commonly utilized materials for stable isotope analysis. Endogenic carbonates are formed by photosynthetic utilization of CO<sub>2</sub> and resultant calcium carbonate supersaturation (often mistakenly referred to as authigenic carbonate). In most temperate and highlatitude regions, endogenic carbonates are precipitated mainly in the summer months during periods of maximum phytoplankton productivity (Leng et al., 1999b, Teranes and McKenzie, 2001). In mid-latitude and tropical lakes, phytoplankton growth may occur throughout the year although other mechanisms, such as supersaturation, may also cause continuous carbonate precipitation (e.g., the Dead Sea aragonite; Niemi et al., 1997). More commonly in the tropics, carbonate precipitation is related to phytoplankton blooms associated with annual lake-water mixing and nutrient availability (sensu Lamb et al., 2002). The advantage of using endogenic carbonate in stable isotope studies is that it provides an integrated climate signal for the whole sample, which may be time-averaged over several years, depending on sedimentation rate. However, there are some potential problems. It can be difficult to distinguish between authigenic (diagenetic carbonate formed within the sediment) and allogenic (detritus derived from the terrestrial environment) carbonates, especially in karstic regions, so there is always the possibility of contamination of the isotope signal from a washed-in component (cf. Hammarlund and Buchardt, 1996). Some carbonates do not precipitate in equilibrium with their environments.

710

711

712

713

714

715

716

717

718

719

720

721

722

723

724

725

726

727

728

729

730

731

732

733

734

735

736

737

Disequilibrium effects (often called 'vital effects' in biogenic materials) have been attributed to rates of precipitation, pH effects, incorporation of metabolic fluids, and growth in microenvironments not typical of the water body as a whole (Leng and Marshall, 2004). Also, there are several endogenic carbonate minerals that could precipitate out in a lake and each mineral has its own mineral-water fractionation (see above). In freshwater systems, calcite (CaCO<sub>3</sub>) usually forms. However, with increasing evaporation, other forms can occur, such as aragonite (CaCO<sub>3</sub>) and dolomite (CaMg(CO<sub>3</sub>)<sub>2</sub>) (e.g., Lake Bosumtwi; Talbot and Kelts, 1986). Physically separating different carbonate minerals is not easy, although respective protocols are available (e.g., Dean et al., 2015). Diatom silica  $\delta^{18}$ O is being increasingly utilized in paleolimnology, and many of the issues are the same as with carbonates. However, the main consideration is that almost pure diatom samples are required as extraction techniques will liberate oxygen from all the components in the sediment (Leng and Barker, 2006). Overall, isotope geochemistry is an essential part of paleoclimatological and (paleo-) limnological research. Over the last few decades, the analysis of isotopes in carbonate materials has contributed significantly to our understanding of a broad array of environmental change research. Nevertheless, advances are still to be made. These include better preparation, analysis, and interpretation of some of the less routine materials (other than carbonate), such as biogenic silica and chironomid chitin (Leng and Henderson, 2013). There is also the up and coming field of determining the excess of <sup>13</sup>C–<sup>18</sup>O bonds in clumped isotopes (Leng and Henderson, 2013). Bulk carbon and nitrogen isotope ratios within organic materials are also frequently analyzed but do not provide specific information and, therefore, are not further discussed here. Moreover, paleoenvironmental studies targeting paleohydrology and biome dynamics increasingly use carbon and hydrogen isotope ratios of specific organic sources and compounds, such as leaf waxes and algal lipids (for details see chapter 2.2.4).

### 2.2. Biological and paleontological data and methods

### 2.2.1. Macrofossils

738

739

740

741

742

743

744

745

746

747

748

749

750

751

752

753

754

755

756

757

758

759

760

761

762

763

Macrofossils include all remains of organisms from the remote past large enough to be visible without a microscope. Although fossils are widely reported from lake sediment cores, obtaining

macrofossils is often a hope, though rarely an objective of drilling campaigns. The larger individual fossils are, the smaller the chance that such fossils will be picked up in a sediment core. The diameter of drill cores (typically 48–85 mm) sets a strong constraint on the possible recovery of macrofossils and their size. Even fossils with a maximum linear size of 2–4 cm unlikely fall within the categories of exquisite preservation and complete recovery. An additional difficulty for the recovery of macrofossils is that cores are typically cut and observed perpendicular to bedding planes, so that macrofossils may easily be overlooked. Recovery of macrofossils from a drilling core may also require disturbing the sediments more than is desirable at the early stages of core documentation (see section 2.1.2.). To overcome this issue, CT- or radiographic images can be obtained of core sections during the core documentation procedure just after opening a core.

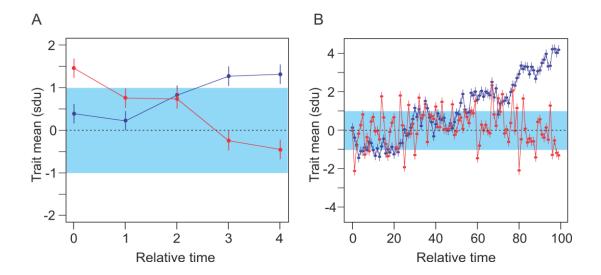
Macrofossils may be obtained from sediment cores as complete body fossils, such as mollusks, plant leaves, or isolated biomineralized parts, such as bones, teeth, charophyte oogones, seeds, plant cuticles, and wood fragments (Taviani et al., 2000; Reinthal et al., 2011; Cohen, 2012; Pepe et al., 2013, Mazzini et al., 2015). Lake sediments regularly yield fossils with exceptional preservation (e.g., Richter and Wedmann, 2005; Smith, 2012), and sometimes the temporal resolution is extraordinary, i.e., centennial to even annual scales (Bell et al., 2006; Hunt et al., 2008; Van Bocxlaer and Hunt, 2013). The choice of drilling sites affects the chances to recover macrofossils as well as fossil preservation (reviewed in Cohen, 2012). For example, drilling in the deeper waters of a meromictic lake is unlikely to yield many macrofossils because the benthic habitats at these sites can usually be expected to have been inhabitable for benthic life for most of the lake's history (see section 2.1.1.), although remains of pelagic organisms, such as lake sardines (Cyprinidae) may end up in such cores (Reinthal et al., 2011). Hence, macrofossils from nearshore habitats generally can be found only in low abundances in offshore cores. Drill sites relatively close to the shores, in general, provide greater potential to recover macrofossils (Harzhauser et al., 2013). However, such sites usually contain large proportions of sand and gravel (indicative for greater water energy and poorer preservation potential), and are subject to sediment redeposition, which makes them undesirable targets for paleoclimate studies and difficult to drill (see also section 2.1.1.). Mid-lake topographic highs are often selected as disturbance can be anticipated to have been limited, but such sites are unlikely the most suitable target of drilling from the perspective of macrofossil recovery. If recovered, macrofossils may serve several research goals, and because of the practical limitations to find macrofossils, we discern here between goals that can be reached with a low number of specimens and those that require the sampling of larger numbers of macrofossils.

Single or scarce macrofossil finds may provide valuable information for the study of paleoenvironments or organismal evolution. They can also facilitate dating analyses, either directly if the fossil provides datable substances (e.g., charcoal, shells, seeds of terrestrial plants, etc.), via the study of ancient amino acids (see section 2.2.5.), or if the macrofossil can be placed into a biostratigraphic framework for the studied basin. It can also be used indirectly if the fossil can be inserted with reasonable constraint into a time-calibrated phylogeny of extant taxa (see section 2.2.9.). Moreover, macrofossils may provide unique opportunities for paleolimnological reconstructions, either via isotope studies (see section 2.2.8.) or via reconstructions directly based on the fossils' properties or habitat characteristics (see section 3.1.). Beyond calibrating the molecular clock (see section 3.2.), macrofossils may give a good insight into organismal evolution including information on how long the taxon is present in the basin, on ancestral character states (see section 3.4.), and on morphological adaptation by comparing the morphology of the fossil to that of modern populations. In the most fortunate case, the fossil may be exceptionally preserved so that attempts to isolate ancient amino acids or DNA can be undertaken (see sections 2.2.5., 2.2.6.).

However, most biological goals relate to community changes over time or morphological evolution, and thus require sampling multiple taxa or individuals per interval (also see section 3.1.). As indicated above, chances to recover macrofossils in substantial numbers relate first to the size of such fossils, but furthermore also to preservation potential (e.g., CaCO<sub>3</sub>-bearing fossils will corrode when deposited below the local carbon compensation depth), general abundance, and lifestyle (e.g., benthic vs. pelagic). Therefore, most of the macrofossils that can be used for goals requiring abundant finds are only marginally larger than microfossils (e.g., fish teeth, or small mollusks; see section 2.2.2.). Continuity of the recovery of such fossils throughout a core relates primarily to the preservation potential under changing chemical conditions (dissolution, corrosion, and abrasion diminish preservation potential) and the patchiness of a taxon's occurrence. Patchy taxa can be expected to occur with great numbers at few intervals, whereas more evenly distributed taxa would occur in smaller numbers throughout more

intervals within a sediment core. The abundance of the target taxon per interval of sediment is the main determinant of the resolution at which the taxon's macrofossils can be studied. For example, if an interval of 2 cm of sediment yields on average 40 seeds, but only 2 fish teeth and 4 mollusks, then the core can be analyzed in 2 cm intervals for plant remains, but perhaps only in 10+ cm intervals for the study of fish teeth and mollusks, which affects the power to discover trends (see the simulation in Fig. 7).





**Fig. 7.** The feasibility to detect ecological or evolutionary signals from drilling data depends on the length of a time series (here expressed as relative time). Simulated time series of a morphological trait (scaled in within-sample standard deviation units; sdu) are represented in A) and B). The trait indicated in blue was simulated with a model of directional change, the red trait with a model of morphological stasis. Parameters were identical for each model in A and B. Only over an extended period of time (B), morphological stasis and directional change can be distinguished (blue area = 2 sdu). Modeling was performed in R 3.3.1 (R Development Core Team, 2015) with the paleoTS package (Hunt, 2006, 2012).

Upon detecting macrofossil remains in lacustrine sediment cores, the specimens are usually picked out, identified and/or counted prior to further analyses, such as dating or the study of biomarkers, isotope and element geochemistry. The advantage of using macrofossils for the latter studies is that analyses may be performed on a single fossil and may yield data on, e.g., seasonal fluctuations. This procedure allows obtaining a more accurate signal than when individuals are pooled or a sample of bulk organic remains is analyzed, because these latter samples provide averaged signals.

Identifications of macrofossils may be challenging because taphonomic processes, such as time

averaging, sorting, and post-mortem pooling (e.g., deposition of two taxa with fine-scaled habitat differences in the same assemblage), might considerably alter the amount of variation observed in a fossil assemblage in comparison to that in a modern population (e.g., Bell et al., 1987; Bush et al., 2002). Furthermore, chronospecies or taxa with character states intermediate to those of two or more modern species remain a problem. They result in the poor applicability of identification keys and potentially in doubtful identifications—much of these aspects are inherent to fossils and hence, apply for microfossils as well. Initial exploratory analyses may be conducted to examine occurrence data (counts) belonging to different groups of taxa (e.g., endemics vs. non-endemics), or to calculate biodiversity or community estimators/indices to compare a number of target assemblages (e.g., faunal and floral compositions before, during, and after a climatic or geological event). If qualitative observations suggest potential morphological changes, measurements may be taken to accurately document these changes through time. Such measurements can range from traditional caliper-measurements to studies of size and shape with fractal dimensions or geometric morphometrics. The choice for a particular method typically depends on the complexity of the signal, the time required to document/measure a single specimen, and the total number of specimens to be studied. 'Targeted macrofossils' may also be studied with more timeconsuming 3D scanning methods and/or biogeochemical analyses (e.g., to document chemical composition, to study diagenetic processes, or to get information on an environmental proxy). After exploratory analyses, more in-depth statistical and time-series studies can be undertaken. Fossils (mainly microfossils) encountered in sediment cores are regularly used for analyses of community composition, often in relation to environmental change (e.g., Cohen et al., 2007; Kröpelin et al., 2008; Harzhauser et al., 2013; also see sections 2.2.2., 2.2.3.) or to document morphological change and evolution in the fossil record (e.g., Pearson and Ezard, 2014 and references therein). For studying shape/community changes related to environmental change or organismal evolution, statistical and timeseries analyses provide a useful framework to explore and test relationships between predictor variables and organismal change, or to fit models of morphological evolution. Major determinants of the power of such time-series approaches to discover ecological patterns will be the strength of the association between the predictor variables and organismal/community change, the range of values of the predictor variable observed throughout the core, and the variation in the dependent variable. To reliably document

843

844

845

846

847

848

849

850

851

852

853

854

855

856

857

858

859

860

861

862

863

864

865

866

867

868

869

870

patterns of morphological evolution in a fossil lineage, a major determinant of analytical power will be the ratio of variation within individual samples to the changes between consecutive samples. For example, fewer specimens per interval will be required to document a strong morphological trend in a time series with limited within-sample variation than for a time-series with the same trend and great within-sample variation. Additionally, as mentioned, the number of sampled intervals throughout the core for which all required data are available and, hence, the length of the time-series is a determining factor of analytical power (Fig. 7). To assess the feasibility of time-series analyses with drill core data, detailed analyses of the anticipated patterns of change and the various components that contribute to the variation in fossil assemblages may be required. Explorations examining variation in homologous or analogous modern faunas and floras may be required to understand how different sources of variation contribute to the total variation observed in fossil assemblages. Dieleman et al. (2015) presented such an exploration for the study of fossil cichlid teeth from the African crater Lake Challa.

Offering suggestions on how future lake drilling campaigns could be designed optimally for the study of macrofossils is not easy. First, strategies depend on the group of macrofossils that is specifically targeted. Second, each ancient lake has unique ecosystems that differ from those of other lakes and the design of the program needs to be adjusted to the specific target lake. Third, the multidisciplinary nature of many drilling operations may regularly weaken the feasibility of obtaining a continuous fossil record due to compromises in site selection (Cohen, 2012; also see section 2.1.).

Nevertheless, promising subprojects based on macrofossils can be constructed, and the following aspects can augment the potential of such programs. Drilling campaigns usually aim to retrieve multiple cores and one (or some) of the drilling locations may be selected where abundant macrofossils can be expected (e.g., Wagner et al., 2014a). Moreover, fossil-bearing outcrops may be present in the basin, and these too may contain a rich archive of faunal and environmental history. An outstanding example is the mollusk fauna from the Turkana Basin (Williamson, 1981, 1985; Van Bocxlaer et al., 2008). However, this example also highlights that interpretations of outcrop data are highly dependent on the available stratigraphic control. Integrating data from lake drilling and the study of fossiliferous outcrops would be a powerful approach to eliminate the weaknesses of individual strategies, and hence to solidify the documentation of the lake's natural history. Specific hypotheses that were constructed based on the study

of the modern fauna and that are testable with macrofossils from sediment cores can provide good objectives for a drilling strategy that maximizes the potential to recover macrofossils.

Several future trends in data generation and analyses specifically geared to macrofossils are conceivable. An important starting point is the diameter of the core. Bigger diameters would increase the potential to obtain macrofossils, however, they would also increase the chance of technical difficulties. Core scanning (i.e., CT-scanning) in a way that allows the non-invasive detection of various macrofossils on bedding planes based on biomineral concentrations, density contrasts, or shape would be invaluable to select targeted parts of the cores for detailed examination, with minimal disturbance to other parts. Furthermore, more automated methods in fossil retrieval and visualization would help and speed up the development of goals based on large numbers of fossils. Automated identification, measurement, and digitization would greatly facilitate the study of macrofossils, but the desirability of such developments ranges beyond the drilling communities at large (e.g., Houle et al., 2003).

# 2.2.2. Microfossils

Lake sediments are also valuable archives of microfossils, i.e., remains or traces of organisms from the past that require a microscope for study. Typical microfossils in sediment cores include plant pollen from seed plants, single-celled protists with biomineralized shells (e.g., calcareous dinoflagellate cysts and siliceous diatoms), as well as small shelled invertebrates, such as ostracods and micromollusks. As the latter share many characteristics with macrofossils (see section 2.2.1.), this review focuses mainly on the discussion of pollen and diatom microfossils, which have great potential for environmental studies based on lake-cores.

#### **Diatoms**

Diatoms (phylum Bacillariophyta) are photosynthetic eukaryotes. Their silica shell ('frustule') preserves exceptionally well, making diatoms one of the most abundant microfossil taxa in lacustrine systems (Gross, 2012). Moreover, the frustules often display species-specific ornamentation, providing important information for identification and classifications (Round et al., 1990).

Ancient lakes regularly display an exceptional diatom biodiversity (Cocquyt, 1998; Levkov et al.,

2007; Mackay et al., 2010; Kulikovskiy et al., 2012; Wagner et al., 2014a) with the total number of morphotypes often exceeding 1,000 (Levkov and Williams, 2012). Most diatom species are benthic; only few species are euplanktonic and spend their entire life cycle in the water column (Stoermer and Edlund, 1999; Khursevich and Prokopenko, 2009; Snyder et al., 2013; Recasens et al., 2015).

Current diatom research in ancient lakes strongly focuses on the reconstruction of paleoenvironments and past environmental fluctuations. One of the most frequently used approaches is the chronological assessment of changes in species composition and relative abundances of the dominant species at various temporal scales (orbital, millennial, centennial, or pluriannual). These community studies are typically undertaken at low taxonomic resolutions (i.e., species from one or several genera are combined) and with a relatively large number of valves to be counted per sampled sediment interval (e.g., 400–600). As habitat characteristics and ecological preferences of many diatom species are well characterized, the collective diatom community found in a sediment sample then becomes an important source for analysis, e.g., with paleoecological transfer functions (see section 3.1.).

However, given that diatom communities in ancient lakes are often dominated by endemic species, approaches based on transfer functions may be problematic due to the lack of analogues in the existing calibration sets. In fact, given the old age of many diatom fossils in ancient lakes, they may not even have extant analogues in the lake (= supralimital evolution; Wesselingh, 2007; Mackay et al., 2010). Nonetheless, some attempts have been made to establish modern diatom calibration sets for ancient lakes (e.g., Lake Baikal; Mackay et al., 2003). These attempts try to overcome the limitation of missing modern analogues by examining modern species compositions along environmental/spatial gradients within the lake. Moreover, some studies suggest that species with similar size and comparable ultrastructural features have similar ecological preferences (e.g., Winder et al., 2009), and this assumption may also be used in establishing calibration sets. In combination with other proxies (e.g., biogeochemical data derived from the same sediment record), these new approaches enable a more reliable paleoenvironmental interpretation of diatom communities (Bradbury, 1999).

Another focus of research on diatoms obtained from ancient lake sediment cores is the assessment of a lake's primary productivity (sensu Battarbee, 1986). As diatoms are important primary producers, their concentration is a good indicator for productivity and epilimnetic nutrient availability (Zhang et al.,

2016). Productivity data have been used, for example, to identify successive glacial and interglacial stages (Rioual and Mackay, 2005; Melles et al., 2012; Meyer-Jacob et al., 2014b). This approach is especially promising if environmental fluctuations are not anticipated to have caused significant changes in diatom species composition (e.g., Cvetkoska et al., 2015).

However, diatom concentrations in drill cores may be affected by taphonomic processes, such as differential dissolution (Ryves et al., 2006). Parameters, such as low temperature, high pH, high detrital mineral content, and grazing, may (selectively) decrease valve preservation, and can lead to the loss of specific taxa, morphological details on individual frustules, or even the entire assemblage (Mackay, 2007; Reed et al., 2010). Moreover, biases in diatom concentrations may result from inwash of specimens from rivers, or from the loss of specimens via the lake's outflow (O'Sullivan, 2004). In addition, diatom concentrations do not account for size differences in taxa or changes in sediment accumulation rates. Therefore, the biovolume accumulation rate, i.e., diatom concentration divided by sediment accumulation rate and corrected for size differences between taxa (O'Sullivan, 2004), could be a more powerful proxy for a lake's productivity (Rioual and Mackay, 2005).

Several other aspects complicate interpretations of diatom records from ancient lakes (Bradbury, 1999). Besides the taxonomical and ecological uncertainties mentioned above, only a fraction of the actual (endemic) biodiversity is known. Moreover, recent changes in diatom species and genus concepts have led to an introduction of more than 5,000 new names (Fourtanier and Kociolek, 2011). Even specialists with several years of experience have difficulties keeping up with these changes and, more importantly, to unify their taxonomic opinions with those of colleagues. Finally, diatom analyses are time consuming, thus limiting the number of samples that can be analyzed. Therefore, samples from sediment cores are often subdivided and analyzed in parallel by several researchers, creating a potential bias in observations. Moreover, species within common planktonic genera, such as *Cyclotella* and *Stephanodiscus*, differ in morphological features that are difficult to assess with a light microscope, potentially increasing determination errors. The problem of taxonomic accuracy is further increased by the cryptic nature of some closely related diatom species, on the one hand, and by a partially high phenotypic plasticity, potentially driven by environmental factors, on the other hand (e.g., Cvetkoska et al., 2012; García et al., 2012). These problems are progressively addressed via molecular analyses and by

cultivation experiments, which have shown that diatoms can change morphological features during cultivation (e.g., Abarca et al., 2014; Rose and Cox, 2014). Nonetheless, diatom studies can provide very valuable insights into the primary productivity of ancient lakes, and into the interpretation of past environmental changes (see section 3.1.).

Pollen

Plant pollen produced by terrestrial seed plants is frequently deposited in lacustrine systems by wind ('pollen rain'), riverine inflow, and animals (e.g., O'Sullivan, 2004). Similar to diatoms, pollen is often well-preserved in long sediment cores. The high resistance to degradation under anoxic/hypoxic conditions is due to the polymer sporopollenin, which is a component of the outer wall (= exine) of pollen grains (Brooks and Shaw, 1978).

The pollen deposited in sediment cores from ancient lakes is an important archive of past environmental and climatic changes. Pollen is typically present throughout the sediment core, thus enabling continuous analyses over long time scales. Moreover, their deposition is usually only affected to limited extent by hydrological and chemical changes within the lake, and, hence, pollen records typically provide accurate reflections of terrestrial events near the studied lake (O'Sullivan, 2004). Finally, pollen deposition in sediment cores may permit the reconstruction of regional changes as pollen rain is often dispersed over long distances. Thus, that the record may contain the signal of both local and regional drivers of environmental change (e.g., Wagner et al., 2014a).

As the composition and provenance of pollen in lake cores are often complex due to varying pollen productivity and dispersal rates (Faegri et al., 1989), significant efforts have been made to understand the extent to which these records represent past vegetation covers (e.g., Davis et al., 2013; Schüler et al., 2014; Trondman et al., 2015; see also section 3.1.) and, hence, how such records should be interpreted. Pollen is generally identified to the genus level, because the pollen of many closely related species cannot be distinguished using transmission light microscopy. Subsequent paleoreconstructions are generally done using pollen diagrams, which utilize information on pollen composition, concentration, and influx values (Berglund and Ralska-Jasiewiczowa, 1986). Past vegetation covers and floral compositions can then be related to the underlying climatic drivers. Tzedakis et al. (1997), for example,

observed a close correlation between herbaceous vegetation and ice volume at a global scale during glacial intervals, whereas forest physiognomy and development appeared closely related to changes in temperature and humidity during interglacials. This study and following work (Tzedakis et al., 2001) reinforced evidence for a broad correspondence between climate signals provided by pollen data in long lacustrine records and oxygen isotopes from marine cores. Other pollen records have allowed to link short-term vegetation oscillations and centennial-scale climatic events on various smaller scales (e.g., Dansgaard et al., 1993; Broecker, 1994; Bond and Lotti, 1995). Pollen records from cores of ancient lakes that have a well-established chronology can thus provide a better understanding of climate forcing from local to global scales over several glacial/interglacial cycles (Litt et al., 2014; Sadori et al., 2016).

Other objectives of pollen analyses in long and continuous sediment records are the reconstruction of species dynamics, dating of extinction events (see also section 3.2.), and the inference of possible refuge areas. Bertini (2010), for example, could show that extinction events following climate changes did not occur synchronously across ecosystems. However, geographically-related records, in general, may show somewhat different vegetation dynamics. Part of the problem is that many previous sediment records have not been studied with a high temporal resolution and/or lack a precise chronological control.

Given the challenges and limitations outlined above for diatom and pollen microfossil analyses from sediment cores, the following recommendations for future deep drilling projects are suggested:

- i) Microfossil studies should be hierarchically structured. As analyses from long records are very laborious and time-consuming, the first target should be to produce low/medium resolution data (e.g., skeleton pollen diagrams with key pollen curves, Sadori et al., 2016 or stratigraphic diatom diagrams, Cvetkoska et al., 2015). This enables a preliminary chronological alignment with major environmental and climatic fluctuations. Only then, high-resolution diatom and pollen studies should be conducted.
- ii) The temporal sampling design should adhere to the main question and time-scale of the respective project. However, in case of uncertainties about the temporal resolution required, subsampling should be set up in a way that samples for higher resolution studies are available even if a first analysis is to

be conducted in lower temporal resolution. This is because resampling of sediment cores that are already in long-term storage may be difficult and/or costly.

- iii) Sediment subsampling should be coordinated (see section 2.1.4.). In order to be able to combine microfossil data sets and link them to other biotic and abiotic data generated in multidisciplinary deep drilling projects, samples should, whenever possible, be taken from the same sample depth.
- iv) Protocols for sample preparation and microfossil identification to be used by all biologists involved in the project have to be implemented. A 'taxonomy working group' should be established that elaborate and share the taxon list with all investigators, defines diagnostic characters for problematic taxa, solves taxonomic disputes, and implements quality control procedures (e.g., Munro et al., 1990).
- Microfossil studies should involve specialists in climate reconstruction and empirical modeling at an
  early stage to improve data quality and the power of subsequent analyses.

We expect to see considerable advances in microfossil biodiversity research in the future, partly driven by ongoing deep drilling projects in ancient lakes. Comparative molecular investigations of recent taxa, particular for diatom analyses, may help clarifying systematic problems, mainly in respect to cryptic species and species with high phenotypic plasticity (Kermarrec et al., 2013). Robust species-level phylogenies could then be used to statistically identify those morphological character states or combinations thereof that have a high diagnostic power. These characters could possibly also be applied to paleo-morphotypes.

As to future pollen fresearch, a better link to studies of plant macrofossils could be established (Birks and Birks, 2000; see also section 2.2.1.). Macrofossils can often be identified with more taxonomic precision than pollen, and in the context of lake drilling, they may provide supplementary information, particularly on water plant communities (Birks and Birks, 2000; Sadori et al., 2010), and taxa that produce very little or no pollen. Integrated paleobotanical analyses may allow creating a more comprehensive picture of paleoenvironmental changes in ancient lakes and their watersheds.

Another promising development is the 3D reconstruction of microfossils. Whereas scanning electron microscopic 3D approaches are still costly and time consuming (e.g., Mansilla et al., 2015), light microscopic 3D solutions are meanwhile offered by several companies.

Bioinformatic advances in image analyses have also led to improved automatic identifications of diatoms (e.g., Jalba et al., 2005; Mosleh et al., 2012; Kloster et al., 2014) and pollen (Guru et al., 2013; Holt and Bennett, 2014; Marcos et al., 2015), potentially reducing processing time and identification biases. Future improvements may further increase the performance of these approaches beyond their current application as preliminary sorting tools.

### 2.2.3. Subsurface biosphere

1068

1069

1070

1071

1072

1073

1074

1075

1076

1077

1078

1079

1080

1081

1082

1083

1084

1085

1086

1087

1088

1089

1090

1091

1092

1093

1094

cycles. Some open questions are:

Over the past decades, marine and continental drilling projects have shown a growing interest in understanding the role of microbes in the complex chemical reactions occurring in the sediments and or the sediment/water interface (Konhauser, 2007). Microbial activity in the water column of modern lakes and oceans is well known in comparison to effects of microbial life in sediments, but despite controversy on specifics, scientists generally agree that the impact of the deep marine biosphere on global biochemical cycles is massive (Whitman et al., 1998; Kallmeyer et al., 2012). As a result, there has been a substantial increase in investigations dealing with microbial activity in freshly retrieved sediments (D'Hondt et al., 2002; Inagaki, 2010). This hidden microbial mass as well as the study of the interactions between microbes and sediments in the marine environment is known as 'deep biosphere research'. Analogously, the study of active microbes in lake sediments through scientific drilling have been labeled as 'subsurface biosphere research'. Many microbes in this subsurface biosphere grow extraordinarily slowly and under extreme conditions (Røy et al., 2012). Their study is critical to understand the physiological abilities and biogeochemical impact of subsurface life within the sedimentary column. Subsurface biosphere studies have only recently been implemented in continental deep drilling projects (Vuillemin et al., 2010; 2013a, b; 2014a; b; Glombitza et al., 2013; Thomas et al., 2014, 2015; also see Ariztegui et al., 2015 for a detailed description of the different sites). The systematic study of the subsurface biosphere in lacustrine sediments will allow geologists and biologists to identify the magnitude and impact of microbes during early diagenesis on both sediments and biological remains. Geomicrobiological studies permit the identification of signatures of former

microbial activity recorded in the sediments as well as investigating their impact in biogeochemical

- i) What are the source, composition, and global significance of subsurface communities in lacustrinebasins?
- ii) What is the impact of environmental change on subsurface biodiversity? Do changes inenvironmental conditions generate changes in microbiomes population diversity and density?
- 1099 iii) How does the diversity and activity of microbial life vary with depth, geochemistry, sediment1100 composition, and age?
- iv) How does the diversity of active and non-active microbes relate spatially across the lacustrine basinat given time slices?
- 1103 v) How do microbes resolve the paucity of nutrients and energy as well as the limits of life in the 1104 subsurface of lakes under contrasting physicochemical conditions?


vi) What is the influence of subsurface communities on paleoenvironmental and paleoclimatic proxies,
minerals, and hydrocarbon reservoirs? How do they alter sediments and hence the data and
interpretations of other workers on deep drilling cores?

Cell counts in recent continental deep drilling in mesosaline Lake Potrok Aike (Patagonia, Argentina) and alkaline Lake Van (Turkey) indicate variable microbial activity at sediment depths reaching down to 100 mcd (Vuillemin et al., 2010; Kallmeyer et al., 2015). Additionally, investigations in hypersaline Dead Sea sediments (Levantine region) have shown a dominant Archaea population down to 200 mcd (Thomas et al., 2014, 2015). These results indicate that further research is critical to obtain more detailed information about the fine-scale mechanisms controlling microbial life in the deep subsurface of ancient lake sediments while answering several of the aforementioned questions.

Compared to their marine counterparts, the study of lacustrine sediments is often logistically easier. However, the implementation of subsurface biosphere studies in lake systems has required new sampling techniques that provide the needed aseptic conditions to avoid contamination. Whereas most ocean drilling vessels have a dedicated laboratory for geomicrobiological sampling on board, the size and configuration of lake drilling platforms prevent setting up a comparable sampling laboratory with conditions of asepsis. Therefore, special on-shore facilities are required to solve this problem. Core sections are transported to this laboratory as frequently as possible, depending on the logistics of the drilling (e.g., distance to the shore, frequency of drilling, and crew rotation; also see section 2.1.).

Moreover, *in situ* sampling procedures allow recovering aseptic samples as well as determining the presence of active microbes (Fig. 8; for details see Vuillemin et al., 2010).





**Fig. 8.** Subsurface biosphere sampling from sediment cores obtained from Lake Potrok Aike (Patagonia, Argentina). A) Sampling window cut in the core under aseptic conditions. B) Methane sampling. C) DNA sampling (photo credits: A. Vuillemin and D. Ariztegui).

Ideally, a geomicrobiological study should be planned well ahead of the start of a drilling operation. It is preferable to have a dedicated core for microbiological and geochemical studies. This will secure the best possible sampling conditions but can cause problems of hole-to-hole correlation because the microbiological results have to be tied with other sedimentological, biological, and geochemical parameters as well as core chronologies. To overcome this issue of missing stratigraphic information, petrophysical properties (whole core MSCL; see section 2.1.4.) of cores dedicated for geomicrobiological research can be measured in the field, or borehole logging can be used (see section 2.1.3). These petrophysical or logging datasets can then be used to generate at least a rough hole/core-to-hole/core correlation and help to embed the geomicrobiological datasets into the common stratigraphic framework and other continuously generated datasets from other holes/cores of the same site.

In some cases it may, for logistical and/or budgetary reasons, not be possible to dedicate an entire drill core to microbiological investigations. If this is the case, there is the possibility to sample the core catchers for microbiological studies. When working with core catcher materials, special care should be

taken to avoid contamination. A recent study that utilized core catcher samples for microbiological

analyses from the Dead Sea ICDP sediment cores and followed appropriate sampling protocols, has proven to produce reliable results (Thomas et al., 2014, 2015).

The significance and validity of the results of subsurface biosphere studies is largely dependent on the quality, speed, and prevailing conditions of the initial sampling. Hence, it is critical to attain a methodological standardization for all lake and ocean deep drilling sites in order to be able to compare results between different campaigns and environments. A generalized protocol would allow reducing the impact of contamination issues, determining the best method to accomplish on-site cell counting, choosing the appropriated sampling methods for further molecular characterization, and designing a proper strategy for sample archiving. Due to the different nature of each drilling project, a protocol for standardized biological sampling, processing, and analysis would be a significant accomplishment.

Recently, the development of genomics and the emergence of high-throughput DNA sequencing technologies have been opening up new possibilities including the expansion of databases, which contain crucial information to define the metabolic pathways of different microbes (also see section 2.2.5.). The latter combined with laboratory culture experiments will be critical to constrain the impact of active microbes on, for example, the carbon cycle and diagenetic processes in the sediments.

As in ocean research, a main challenge for the development of subsurface biosphere studies in lacustrine settings is to communicate the potential of these investigations to the broader scientific community participating in deep drilling projects. It is also important to involve geomicrobiologists in discussions about the effects of an active biosphere on the subsurface environment and sediment composition. Paleoclimatological reconstructions largely depend on the use of a variety of petrophysical, geochemical, and biological proxies. Proxy responses are typically interpreted to reflect the environmental/climatic conditions during the time of deposition. However, organic compounds (ancient DNA, see section 2.2.5; biomarkers, see section 3.3.) as well as element and isotope compositions (see section 2.2.8.) may be altered by microbially induced processes long after deposition, thus biasing and complicating the interpretation of proxies. A precise understanding of the influence of different microbial communities on compositional changes after burial is of vital importance for a better understanding of proxy responses and their interpretation.

### 2.2.4. Biomarkers

1173

1174

1175

1176

1177

1178

1179

1180

1181

1182

1183

1184

1185

1186

1187

1188

1189

1190

1191

1192

1193

1194

1195

1196

1197

1198

1199

Biomarkers are source-specific organic molecules, i.e., they are synthesized by living organisms in aquatic or terrestrial settings for specific organic tissue types, e.g., cell membranes or protective and supporting tissue, or to fulfill specific functions, e.g., energy storage or pigmentation. The presence of such compounds in lacustrine sedimentary records is a testimony that, in the past, certain groups of organisms occurred in aquatic and terrestrial habitats of the catchment of the studied lake basin. In ancient lakes, occurrences of organisms may even be modified by geological processes, such as tectonic subsidence or uplift, changing catchment topography, and material fluxes within the watershed. This, in turn, can be detected by biomarkers. Very few individual biomarkers are species-specific, and there is considerable overlap in biomarker profiles of large groups of organisms. Still, many biomarkers can be chemotaxonomically assigned to groups of organisms that characterize a specific habitat. Furthermore, organic matter pools of living and decaying biomass (aquatic/terrestrial vegetation, sinking particles/plant litter, soil organic matter) produce equally specific combinations of biomarkers, i.e., an organic geochemical fingerprint that can be interpreted to represent an ecosystem (e.g., Holtvoeth et al., 2016). Thus, 'source-specific' may refer to a specific organic matter pool, a group of organisms, or to individual species. The most fundamental distinction as to the sources of organic matter in sedimentary records that biomarkers can provide is between aquatic and terrestrial plant biomass, based on the fact that vascular plants (higher land plants) require structurally supportive and protective tissues that are not present in non-vascular, aquatic plants. Some other biomarkers indicate highly specific adaptions of their source organisms to environmental conditions. For example, pigments of anaerobic phototrophic bacteria indicate past anoxia in the photic zone of the water column when found in lacustrine sediments (Hanisch et al., 2003; Castañeda and Schouten, 2011). The association of biomarkers to specific ecological functions or conditions highlights a fundamental principle behind many biomarker applications in paleo-environmental research. Organic matter inventories over time may document fluxes in various biomarkers in response to largely climatically controlled environmental parameters, e.g., temperature and the supply of moisture. Factors, such as

catchment topography and lake bathymetry, also determine organic matter pools through, for example,

soil thickness and stability, weathering and erosion rates, run-off modes, the extent of the littoral, all of which also affect organic matter degradation during storage, transport, and deposition. Thus, the two main approaches in biomarker studies are to infer i) sources of organic matter and ii) environmental parameters (Table 2.)

Table 2

Biomarker-based approaches that determine sources of organic matter and environmental parameters, with examples of relevant literature.

Parameters	Molecular evidence	References
Organic matter source		
Aquatic biomass (phytoplankton/algae, zooplankton, macrophytes, bacteria, archaea)	<ul> <li>chemotaxonomic compounds, incl. membrane lipids, storage lipids, pigments</li> <li>compound-specific stable isotopes (δ<sup>13</sup>C, δ<sup>2</sup>H, δ<sup>15</sup>N)</li> </ul>	Volkman et al. (1998), Meyers (2003), Castañeda and Schouter (2011)
Terrestrial vegetation (woody/non-woody vegetation, angiosperms/ gymnosperms, C3/C4 plants)	<ul> <li>chemotaxonomic compounds and compound distributions, incl. membrane lipids, leaf waxes, lignin phenols</li> <li>compound-specific stable isotopes (δ<sup>13</sup>C, δ<sup>2</sup>H, δ<sup>15</sup>N)</li> </ul>	Meyers (2003), Castañeda and Schouten (2011)
Soil organic matter (belowground biomass, incl. degraded plant debris, roots, bacteria, archaea, fungi)	<ul><li>biomarkers from soil microbial organisms (membrane lipids)</li><li>biomarkers from root material (suberin monomers)</li></ul>	
Burned biomass	- pyrogenic compounds	Denis et al., 2012
Environmetal parameters		
Lake surface temperature (LST)	<ul> <li>alkenone unsaturation index (Uk<sub>37</sub>, from C<sub>37</sub> alkenones of haptophyte algae)</li> <li>tetraether index (TEX<sub>86</sub>, from glycerol dialkyl glycerol tetraethers/GDGTs of aquatic archaea)</li> </ul>	Castañeda and Schouten (2011) Schouten et al. (2013)
Mean annual air temperature (MAT)	<ul> <li>methylation and cyclisation of branched archaeal tetraethers (MBT, CBT)</li> </ul>	
Moisture source (hydrology)	- compound-specific hydrogen isotopes $(\delta^2 H)$	Huang et al. (2002, 2004), Sachse et al. (2004
Soil pH	- MBT, CBT	Weijers et al. (2007), De Jonge et al. (2014)

Both approaches are frequently applied in paleoenvironmental studies as ecosystem functions are adjusted to environmental parameters. In tropical and subtropical settings, for example, information on moisture supply and evapotranspiration, which can be detected by plant wax  $\delta^2$ H, can be combined with carbon isotope data of the same plant wax  $\delta^{13}$ C (e.g., Berke et al., 2012) to trace the abundance of C4 vegetation through time. Carbon and hydrogen isotope records indicating shifts in climatically controlled hydrology and types of organic matter can then be used for climate modeling (Aichner et al., 2015). Lipid biomarkers provide highly specific proxy data that support and validate data from other organic sediment components, in particular, palynological and bulk organic matter data (see section 2.2.2.). Relatively fast and cost-efficient bulk geochemical proxies, such as carbon to nitrogen ratios (C<sub>org</sub>/N<sub>tot</sub>), bulk organic carbon isotopes ( $\delta^{13}C_{org}$ ) or hydrogen and oxygen indices (HI, OI) from Rock-Eval pyrolysis, are useful tools to explore aspects of environmental variability. Although bulk proxies provide limited environmental information, they do have the potential to indicate major changes in sources and/or fluxes of organic matter (see Meyers, 2003 for a review). Furthermore, bulk analyses facilitate the formulation of detailed hypotheses and the design of targeted, high-resolution biomarker studies. A popular strategy for paleoenvironmental analyses therefore is to compare biomarkers with proxy data from palynology and bulk organic geochemistry. Examples include studies of East African lakes, combining pollen data with compound-specific carbon and hydrogen isotope data, lignin composition, and lake surface temperature data (Tierney et al., 2010; Berke et al., 2012). A basic problem is that biomarkers, as any organic substance left behind by a deceased organism, are affected by microbial and physicochemical degradation, which can occur before or after deposition in the sediments. Nitrogen- and oxygen-containing compounds, such as carbohydrates or amino acids, are prone to microbial degradation (see also section 2.2.3.), whereas molecules based on hydrocarbons, such as lipids, may preserve source-specific information over geological timescales, i.e., over hundreds of millions of years (e.g., Marynowski et al., 2011; Izart et al., 2012; Rohrssen et al., 2013). The oldest deep-time context from which biomarkers have been interpreted dates back ~1.6 billion years (Pawlowska et al., 2013). Microbial degradation may selectively alter the relative amounts of lipid biomarkers of different recalcitrance or that are bio-accessible, e.g., in a clay mineral matrix. In order to

1210

1211

1212

1213

1214

1215

1216

1217

1218

1219

1220

1221

1222

1223

1224

1225

1226

1227

1228

1229

1230

1231

1232

1233

1234

1235

minimize diagenetic bias, biomarker proxies are generally based on ratios or distributions of compounds of the same compound class that also likely derive from similar source tissue types.

1237

1238

1239

1240

1241

1242

1243

1244

1245

1246

1247

1248

1249

1250

1251

1252

1253

1254

1255

1256

1257

1258

1259

1260

1261

1262

1263

In the following, we discuss some practicalities of biomarker approaches, focusing on the recovery of paleoenvironmental records from ancient lakes, and including strategic considerations in order to gain maximum and reliable information from biomarker studies.

Lipid biomarkers are principally extracted from sediment samples by organic solvents through the application of a range of extraction techniques, in particular sonication, accelerated solvent extraction (ASE), and microwave-assisted solvent extraction (MAE), all of which are fast methods for high sample throughput (Camel, 2000; Kornilova and Rosell-Melé, 2003). Although time consuming and using greater quantities of solvent, Soxhlet extractions are a suitable option for the study of sediments with very low organic matter content. Once extracted, the lipids can be identified and quantified by gas chromatography-mass spectrometry (GC-MS). In cases where differences in ionization during GC-MS analyses may lead to quantitative bias, a standard gas chromatograph fitted with a flame ionization detector (GC-FID) is used for quantification instead. A typical application is the quantification of haptophyte-derived alkenones, which can provide information on paleo-surface water temperatures (Uk<sub>37</sub> LST proxy, Table 3). Larger molecules, such as bacterial bacteriohopanepolyols (BHPs) or archaeal glycerol dialkyl glycerol tetraethers (GDGTs), which also provide temperature proxies for lake surface waters as well as for soils, are analyzed by high-performance liquid chromatography-mass spectrometry (HPLC-MS). Lignin phenols used for vegetation reconstructions or terrestrial input can be analyzed efficiently by pyrolysis-gas chromatography-mass spectrometry (Py-GC-MS; e.g., Ishiwatari et al., 2006). For compound-specific stable isotope analyses ( $\delta^{13}$ C,  $\delta^{2}$ H,  $\delta^{15}$ N), compound classes or individual compounds can be isolated either through standard flash chromatography or automated preparative methods (prepGC, prepHPLC).

However, a single lab is rarely able to produce the complete suite of biomarker proxy data. One possibility to increase material- and cost-efficiency of multiproxy biomarker studies is to design a coordinated approach and to distribute splits of the total lipid extracts (TLEs) for various applications rather than bulk sediments samples.

The inter- and intra-habitat heterogeneity of biomarkers leads to the fundamental problem that biomarker-based proxies often are not interchangeable between investigated lake basins. Therefore, it is highly recommended to include a survey of the modern biomarker sources within the catchment of an environmental archive (biogeochemical fingerprinting) when planning biomarker-based paleoenvironmental research. In this context, it is crucial to correctly identify the major sources of sedimentary organic matter. For example, rather than the living vegetation itself, plant litter is a major source of terrigenous organic matter. This is important as the biomarker composition of plant litter is already altered compared to living biomass due to degradation processes that begin as soon as a plant dies. Soils are another major organic matter pool within many lacustrine basins. Furthermore, as they accumulate over time, soils integrate the biogeochemical signature of the changing vegetation cover and its degradation products and of belowground biomass (root material plus fungal and bacterial biomass). Thus, biogeochemical fingerprinting of the major organic matter pools facilitates the correct identification of the sources of the organic matter in lake sediments and helps assessing potential input of pre-aged material, which can lead to considerable bias in high-resolution records (Douglas et al., 2014). A large uncertainty also affects the interpretation of stable isotope data, in particular, for hydrogen isotopes (Sachse et al., 2012). Determination of the carbon and hydrogen isotope composition of biomarkers from the major organic matter pools in the modern environment of a lacustrine catchment is needed in order to improve the understanding of the impact of hydrological changes on compoundspecific isotope compositions (see Wilkie et al., 2013 for the Lake El'gygytgyn drilling project). For paleotemperature reconstructions, a surface sediment-surface water calibration is highly recommended due to the many factors that can bias biomarker-based temperature proxies in lacustrine settings. Unless sediment cores are stored in a freezer, microbial breakdown processes continue to alter organic matter in the sediments. Samples for biomarker studies should therefore be taken from the cores at the earliest possible occasion and then be frozen (ideally at -80 °C) or freeze-dried as soon as possible to prevent further microbial degradation. Even after freeze-drying, cold storage is advisable in order to preserve labile biomarkers, such as mono- and poly-unsaturated fatty acids. During sampling and storage, it is crucial to avoid contamination with organic compounds derived

from petroleum products such lubricants and plastics (also see section 2.1.2.). Polyethylene (PE), which

1264

1265

1266

1267

1268

1269

1270

1271

1272

1273

1274

1275

1276

1277

1278

1279

1280

1281

1282

1283

1284

1285

1286

1287

1288

1289

1290

is commonly used for soft plastics, such as sampling bags or the lids of sample containers, releases a series of compounds, in particular branched alkenes with quaternary carbon atoms (BAQCs), which can contaminate even freeze-dried sediment during prolonged storage (Brocks et al., 2008; Holtvoeth, unpublished data). Samples should be transferred into furnaced glass jars or vials, or into containers lined with combusted foil (aluminum foil heated to 450°C for at least 4 h).

1292

1293

1294

1295

1296

1297

1298

1299

1300

1301

1302

1303

1304

1305

1306

1307

1308

1309

1310

1311

1312

1313

1314

1315

1316

1317

1318

The study of biomarkers preserved in lacustrine sediments has developed strongly ever since their potential for paleo-environmental reconstructions was recognized and developed from the late 1960s onwards (e.g., Cranwell, 1973; Brooks et al., 1976). This is largely due to the rapid advance of analytical technology and the increase in analytical capacity. Promising analytical methods are established using advanced detectors for mass spectrometry, such as a quadrupole time-of-flight mass detector (GC/Q-TOF) or orbitraps, increasing resolution and precision in the detection of molecular fragments. Moreover, high-temperature GC-MS applications extend the range of GC-amendable compounds towards high-boiling biomarkers (e.g., wax esters, triacylglycerides, GDGTs; Sutton and Rowland, 2012). A dynamic field with great potential for biogeochemical fingerprinting of archaeal and bacterial organic matter sources and reconstructions of microbial ecology is the analysis of compounds derived from bacteriohopanepolyols (BHPs; Talbot et al., 2003; Zarzycki and Portka, 2015) and of intact polar lipids (IPLs; Rethemeyer et al., 2010; Tierney et al., 2012; Buckles et al., 2014). A recent and entirely different approach to the use of biomarkers as indicators of ecosystem change is the application of advanced statistical programs integrated in the analytical software for identifying the key variables in biomarker screening data that may include hundreds of compounds in an environmental sample (lipidomics, environmental metabolomics; Bundy et al., 2009). Finally, genetic research targeting enzymatically controlled molecular adaptions of organisms to certain environmental conditions is fundamentally changing the conventional interpretation of biomarker data. Rather than linking a biomarker to the presence of a certain organism or groups of organisms, it can instead be assigned to a specific ecological niche (e.g., Welander et al., 2012). This change in view is important for the understanding of the geochemical fingerprint that past ecosystems left behind and opens up new possibilities to interpret assemblages of biomarkers that, individually, had been regarded as unspecific.

### 2.2.5. Ancient amino acids

1319

1320

1321

1322

1323

1324

1325

1326

1327

1328

1329

1330

1331

1332

1333

1334

1335

1336

1337

1338

1339

1340

1341

1342

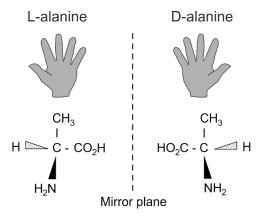
1343

1344

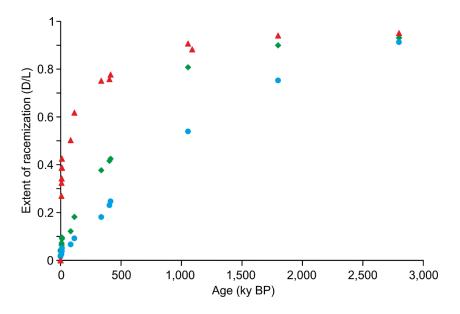
1345

Towards the end of the 19<sup>th</sup> century, the first identification of the likely remains of proteins in fossils paved the way for their use in the earth sciences. Amino acids, the building blocks of proteins, are found in all living tissues and can be preserved in subfossil biominerals, such as shells, as well as in sediment. Analysis of these ancient amino acids has proved important for three main avenues of research: dating (via amino acid geochronology), species identification (via paleoproteomics), and to assess the integrity of the organic matter for other biomolecular studies (e.g., aDNA). Amino acids can be used for dating purposes because of amino acid racemization (AAR), i.e., the time-dependent breakdown of proteins (and their constituent amino acids) in fossils. Spanning an age range from 10 years ago up to as long ago as a few million years, the method is applicable to the whole of the Quaternary Period (see Lowe and Walker, 2015 for a recent review). Advances in chromatography, preparation methods, and the choice of material for dating have greatly improved the accuracy of the methods, and demonstrate the technique's potential for developing regional Quaternary chronologies around the world (e.g., Penkman et al., 2011; Wehmiller, 2012). Identification of endogenous amino acids in Cretaceous and Paleogene samples (Miller and Hare, 1980; Penkman et al., 2013) opens up the opportunity to use other protein degradation reactions to date material over much longer timescales. The 20 naturally-occurring amino acids all have a central carbon atom (the  $\alpha$ -C) with four attached groups: an amino group (NH<sub>3</sub>), a carboxylic acid group (COOH), hydrogen (H), and a side chain (R) that defines the type of amino acid. In glycine, the side chain is H, but for all other amino acids, the  $\alpha$ -C has four different groups (Fig. 9). The four distinct groups connected by single bonds make the  $\alpha$ -C a chiral center, meaning that it can exist as two stereoisomers: the *laevo* (L-form) and *dextro* (D-form), named after the optical activity of glyceraldehyde. In living organisms, proteins are almost exclusively made from the L-form. However, this dominance of one form is thermodynamically unstable, so after death, a spontaneous reaction occurs to balance the abundance of both forms. The extent of AAR is analyzed by gas or liquid chromatography and recorded as a D/L value. AAR continues until a dynamic equilibrium is reached (usually D/L=1). First applied to fossil shells (Hare and Abelson, 1968), AAR geochronology

measures the extent of this degradation in fossils as an index of relative age (an aminostratigraphy), which can provide calibrated ages in combination with known-age samples or detailed temperature records (Fig. 10). This then may allow correlation of deposits with the marine oxygen isotope stage (MIS) record (for lacustrine deposits see McCoy, 1987; Bowen et al., 1989; Magee et al., 1995; Oviatt et al., 1999; Kaufman, 2003a; Ortiz et al., 2004; Penkman et al., 2011), to a sub-MIS level for at least the Late Pleistocene.



**Fig. 9.** Most amino acids have no plane of symmetry, just like hands, so their mirror images are non-superimposable and therefore distinct from each other. The breakdown of left-handed molecules to the right-handed form over time provides a mechanism for estimating age of fossil material.



**Fig. 10.** The increase in racemization in the opercula of the snail species *Bithynia tentaculata* with age for the free amino acid (FAA) aspartic acid (Asx; red symbols) and the total hydrolysable amino acids (THAA) valine (Val;

blue symbols) and alanine (Ala; green symbols) from British deposits with independent geochronology. Asx racemizes rapidly and is therefore most valuable for separating sites younger than MIS 7 in these temperate deposits. Val, in contrast, racemizes more slowly and is able to differentiate between sites back to the Pliocene, but provides poorer resolution for young sites. Utilizing multiple amino acids with different rates of degradation therefore enables greater time depth and age resolution. Image modified from Penkman et al. (2011).

Protein degradation consists of a series of chemical reactions that are dependent on time, but also on environmental factors (e.g., pH, availability of water, temperature), which can confound the time signal. These difficulties in AAR's early applications have led to a focus on analyzing 'closed-system' protein from fossil samples (Towe, 1980), where the fraction of protein analyzed is physically or chemically shielded from the environment. The chemically-isolated 'intra-crystalline' fraction found in mollusk and egg shells forms such a closed system, meaning that the AAR within this fraction is solely dependent on time and temperature, and therefore predictable (Brooks et al., 1990; Sykes et al., 1995; Penkman et al., 2008). AAR has been particularly successful in dating carbonate fossils (shells, eggshells, foraminifera, ostracods) and in long-lived biominerals (e.g., corals), providing age information within an individual sample (Hendy et al., 2012). In subfossil samples, the different proteins break down at different rates, so analyses are undertaken on monospecific samples (usually individual mollusk shells, a few mg in weight). Labs performing AAR have developed dating frameworks for a large number of commonly occurring species, but tests can be undertaken on additional species to examine whether they would be suitable for AAR dating. The crystal phase of calcite (e.g., opercula, eggshell, ostracods) are more stable over longer timescales and are therefore preferred for material of Early and Middle Pleistocene age (Penkman et al., 2011).

The rate of breakdown towards D/L equilibrium in the intra-crystalline fraction is still affected by temperature, so comparative frameworks need to be applied from regions with a broadly similar temperature history. However where age control is available, the extent of racemization can then be used to estimate the effective diagenetic temperatures (Kaufman, 2003b). Published amino acid data are now being archived by NOAA and are freely available at http://www.ncdc.noaa.gov/paleo/aar.html.

The advent of soft-ionization mass spectrometers made protein sequence identification more routine, and this was soon applied to fossil material (Ostrom et al., 2000). The ordering of the amino acids in a

peptide chain (its sequence) can be diagnostic of the species from which it came, and therefore identification of specific ancient proteins informs on the past biota (Buckley and Wadsworth, 2014). While the evolutionary picture from proteins is not as detailed as that from aDNA (as changes in the peptide sequences are significantly slower), proteins are significantly more stable than DNA (see section 2.2.6.), allowing identification of peptide sequences (and hence phylogenetic information) from material where aDNA is not recoverable (Cappellini et al., 2011). Focusing initially on Pleistocene bones and shell, this technique has primarily been applied to terrestrial deposits, but the excellent preservation of organic material in lake sediments (often due to anoxic conditions) lends itself to the expansion of paleoproteomics to lacustrine material.

For all biomolecular analyses, it is critical to identify and exclude contamination. One advantage of protein analysis is that (unlike aDNA) proteins do not have to be amplified for detection, while the predictable nature of protein degradation enables identification of modern contamination (e.g., Buckley et al., 2008). Amino acid analysis of sedimentary material provided a useful tool for identifying the presence of original biomolecules, and hence helped authenticate the oldest DNA sequences yet recovered (Willerslev et al., 2007).

A non-specialist can collect material and/or sediment samples in the field, and samples should be stored at or below room temperature. Biominerals for AAR dating are typically obtained from wet-sieved residues of sediment samples. Development of better preparative and analytical methodologies is allowing analysis of smaller and more degraded samples, while protein databases to match recovered sequences against are ever-growing, enabling more accurate species identifications. Amino acids and proteins are present in geological samples, and our abilities to use the geochronological and biological information they hold are advancing rapidly.

## 2.2.6. Ancient DNA

The analysis of ancient DNA (aDNA), i.e., DNA of long-dead specimens (Krause, 2010), has become an emerging field in evolutionary biology and paleoecology during the last decades (e.g., Hofreiter et al., 2001; Pääbo et al., 2004; Willerslev et al., 2014; Hagelberg et al., 2015; Birks and Birks, 2016). Ancient DNA provides a unique opportunity to assess paleo-biodiversity, and to unravel past evolutionary and

environmental processes by comparing genetic information of fossil and extant organisms. Moreover, as the nucleotide sequence of DNA fragments ('DNA sequences') can be digitally encoded in a standardized way and stored in public databases, newly generated DNA sequences are directly comparable to previously generated data. Ancient DNA may be isolated from (parts of) specimens preserved in sediment cores (incl. mummified tissues, bones, teeth, or other biomineralized material) or, more commonly, as 'sedimentary aDNA', i.e., organismal DNA that has been released into the water or directly into the sediment, often in the absence of visible fossils (Parducci et al., 2013, 2015; Pansu et al., 2015). However, aDNA is often of poor quality compared to DNA from samples of extant organisms as DNA molecules exponentially degrade in smaller fragments after the dead of an organism (Hofreiter et al., 2001; Allentoft et al., 2012). In addition, microorganisms may digest aDNA and even introduce mutations (Hofreiter et al., 2001; Krause, 2010 and Allentoft et al., 2012). These microbial effects are of particular concern for sedimentary aDNA analyses, as the respective DNA molecules are largely unprotected against the environment. Other factors determining degradation are, among others, time, environmental temperature, oxygen content, pH, sediment type and composition, and presence of free water (Allentoft et al., 2012; Hagelberg et al., 2015). Once a critical sequence length of approximately 15–25 nucleotides is reached, these DNA fragments lose their unique fingerprint and can no longer be used for comparative studies. The two main methods to decode aDNA are PCR-directed sequencing and direct sequencing. For PCR-directed sequencing, short oligonucleotides ('primers') have to be designed that selectively bind to a complementary aDNA target region. The advantage of this method is that a specific region (e.g., a particular gene or part of a gene) can be targeted, that the number of read errors is relatively low, and that contamination (e.g., through microbial DNA) is limited by the use of taxon-specific primers. Disadvantages are that the aDNA fragments targeted have to be relatively long (typically several

hundreds of nucleotides) and the need to design specific primers, which is often difficult in the absence

millions of short aDNA fragments can be directly encoded using 'next generation sequencing' platforms

aDNA fragments (i.e., with fragments as short as 25 nucleotides; Storvall et al., 2013), but the numerous

(e.g., Metzker, 2010; Mardis, 2011). These high-throughput methods work well with highly degraded

of reference data. In contrast, direct sequencing does not require specific primers and thousands or

1417

1418

1419

1420

1421

1422

1423

1424

1425

1426

1427

1428

1429

1430

1431

1432

1433

1434

1435

1436

1437

1438

1439

1440

1441

1442

1443

individual aDNA reads have to be assembled using reference databases, which so far cover mainly 'model' organisms. Moreover, as no taxon-specific primers are used, contamination with exogenous DNA may constitute a major problem even though parts of these contaminations can be recognized *a posteriori* using bioinformatic tools (e.g., Schmieder and Edwards, 2011).

Despite numerous methodological advances, aDNA analyses from lake-core materials remain problematic. Reasons are the small amount of available material, the highly degraded nature of aDNA from sediment cores, read errors, contamination, and incomplete reference databases (*sensu* Krause, 2010; Pedersen et al., 2013; Birks and Birks, 2016). Therefore, aDNA from lake sediments is currently mainly used for biodiversity assessments of Late Pleistocene and Holocene communities (Bissett et al., 2005; Anderson-Carpenter et al., 2011; Boessenkool et al., 2014; Pansu et al., 2015), particularly as complementary information to fossil data (*sensu* Jørgensen et al., 2012; Parducci et al., 2013).

Though respective analyses from ancient lake cores are still lagging, we expect to see more paleobiodiversity assessments based on aDNA analyses in future deep drilling projects. Given that shallow areas in ancient lakes are typically more biodiverse than deep sites, we suggest to retrieve aDNA samples from near-shore sediment cores (although temperature and O<sub>2</sub> content in these areas might be higher, thus accelerating degradation; see also sections 2.1.1. and 2.2.1. about the disadvantages of near-shore sites and Cohen, 2012 for issues related to geological conditions in general). A principle problem is contamination with exogenous DNA. Therefore, cores have to be sampled under aseptic conditions and sedimentary aDNA sampling is ideally done directly in the field. However, previous studies have shown that aDNA can also be isolated from lake sediments after long-term refrigeration at 4°C (Bissett et al., 2005). Respective procedures of field sampling are similar to those used in deep biosphere studies (Ariztegui et al., 2015; also see section 2.2.4.). For this reason, coupling aDNA and subsurface biosphere studies in ancient lake drilling projects is advisable.

Future studies will probably use direct high-throughput sequencing, perhaps extending the time frame of analyses to the Middle Pleistocene. However, the usefulness of high-throughput approaches may also increase once more extensive reference DNA datasets are established that include genetic information on both fossil and extant species. We therefore recommend to couple future aDNA studies in ancient lake drilling projects with genetic and genomic studies on extant species (see also section 3.3.).

## 2.3. Data accessibility and storage

1473

1474

1475

1476

1477

1478

1479

1480

1481

1482

1483

1484

1485

1486

1487

1488

1489

1490

1491

1492

1493

1494

1495

1496

1497

1498

Long-term core and sample storage as well as data accessibility and curation are of fundamental importance in light of the immense financial, logistic, labor, and intellectual efforts associated with scientific drilling projects. Over the last decades, core repositories (e.g., Bremen Core Repository (BCR), Bremen, Germany; Kochi Core Center (KCC), Kochi, Japan; National Lacustrine Core Facility (LacCore), Minneapolis, USA), equipped for core processing and particularly designed for the long-term storage of cores, samples, and data were established in order to service the scientific drilling community and to guarantee the accessibility of samples, relevant drilling metadata, and initial core descriptions (ICD) for extended periods. Project parties of scientific drilling projects are conventionally obliged to generate ICD-data, which typically encompasses whole core and split core MSCL data, split core surface imaging, visual core descriptions, smear slide analysis, and core correlation points (Fig. 3). ICD data is crucial for subsequent sample selection by those directly involved, or others that intend to study samples after the moratorium has ended (commonly two years after drilling). All relevant metadata and initial datasets generated on-site during drilling and laboratory-based core processing should, by default, be uploaded into dedicated, specific databases such as the ICDP Drilling Information System (DIS) for archival in professionally managed server facilities. In order to assure globally unique identifiers (Sample ID's) for long-term traceability between samples and data, International Geo Sample Numbers (IGSNs; http://www.geosamples.org/aboutigsn) for each type of sample generated should be registered and assigned appropriately through the System for Earth Sample Registration (SESAR, http://www.geosamples.org/) by each project. Furthermore, fundamental datasets along with datasets published in scientific publications by scientific drilling project parties have to be made available through online databases such as PANGAEA (http://www.pangaea.de/) and/or NOAA National Geophysical Data Center Index to Marine and Lacustrine Geological Samples (http://www.ngdc.noaa.gov/mgg/curator/curator.html) in accordance with ICDP and national funding agency rules.

However, most of the data storage and data sharing policies outlined above only apply to primary data generated from sediment cores. In contrast, there are still no generally accepted rules for storing and sharing secondary data and materials obtained during drilling campaigns. As a minimum, geological and biological voucher materials should be deposited in a freely accessible and internationally recognized scientific collection. Moreover, data should be made available through major public databases such as NCBI's GenBank (http://www.ncbi.nlm.nih.gov/genbank), the Paleobiology Database (https://www.paleobiodb.org), or the citable Dryad Digital Repository (https://datadryad.org).

# 3. Integrating geological and biological data

In section 2, we have shown that many different types of data, both geological and biological, can be obtained from drilling campaigns. Despite this rich variety of data types, lake drilling long remained the domain of earth scientists. As a result, many geological and paleolimnological analyses are well established and have been reviewed abundantly before (e.g., Cohen, 2003; O'Sullivan, 2004). In comparison, the use of organismal approaches to sediment-core data for questions related to environmental and evolutionary biology are newer, and therefore we focus here on data analysis methods that fall within this scope. We start with paleolimnological reconstructions as a nexus of environmental inquiry between strictly geological and biological approaches, then discuss the consequences of environmental change for biological diversification processes, and finally deal with aspects of the natural history of biota, i.e., timing evolutionary events and tracing character evolution.

# 3.1. Paleolimnological reconstruction

A major goal of scientific drilling projects in ancient lakes is the reconstruction of their paleolimnology and paleoclimate (Cohen, 2012). Sediment records revealed, for example, regional climatic and environmental expressions of Milankovitch/glacial-interglacial cycles (e.g., Hooghiemstra, 1989; Kashiwaya et al., 2001; Wagner et al., 2014a) and their extremes in polar and tropical realms (e.g., Cohen et al., 2007; Melles et al., 2012).

Traditionally, paleolimnological reconstructions are primarily based on micro- and macrofossils, both from sediment cores (primary data) and outcrops (secondary data) (see sections 2.2.1., 2.2.2.). However, modern reconstructions also integrate sedimentological, geochemical, and isotope information, thus enabling a more comprehensive assessment of paleoconditions in a given lake and its watershed. These conditions include, for example, past lake-level fluctuations (Filippov and Riedel, 2009) or changes in water depth (Lyons et al., 2016; Magyar et al., 2006), oxygen conditions (Costa et al., 2015), salinity (Mischke et al., 2010), water temperature (Goodwin et al., 2003; Castañeda and Schouten, 2011; Recasens et al., 2015), or primary productivity (Langlet et al., 2007; Recasens et al., 2015). Paleolimnological reconstructions often provide a well-informed picture about past regional (e.g., Bergner and Trauth, 2004; Stager et al., 2009) or local environmental conditions (e.g., Mourguiart et al., 1998). Although the resolution and the indicative power of paleolimnological reconstructions largely depends on the availability and quality of the respective fossil record, preserved biological recorders sometimes reflect past climate and environmental changes even on the scale of decades or years (e.g., Ghinassi et al., 2015). Analytical approaches for paleolimnological reconstructions range from qualitative to semiquantitative and quantitative analyses. Qualitative inference is based on linking ecological and environmental information using indicator species, whereas semi-quantitative analyses utilize estimated changes in fossils proportions and involve a link between environmental and biotic information (Cohen, 2003; Birks et al., 2012; also see section 2.2.). These approaches usually employ models ('paleoecological transfer functions', Fig. 11) that correlate modern species assemblages (i.e., composition or abundances) and their environmental characteristics ('calibration'; Cohen, 2003; Juggins and Birks, 2012). Subsequently, fossils are used to infer paleoenvironmental conditions based on the revealed assemblage-environment relationship. Transfer functions require a reference data set (= 'training set'), i.e., a data matrix that contains information on the distribution and abundance of recent species, either found in the water column or in surface sediments, together with information on the environmental variables that drive these distributional patterns. Ideally, a training dataset should be produced under controlled laboratory conditions, subjecting an organism or community (e.g., phytoplankton) to a range of environmental conditions for establishing a causal link between the

1524

1525

1526

1527

1528

1529

1530

1531

1532

1533

1534

1535

1536

1537

1538

1539

1540

1541

1542

1543

1544

1545

1546

1547

1548

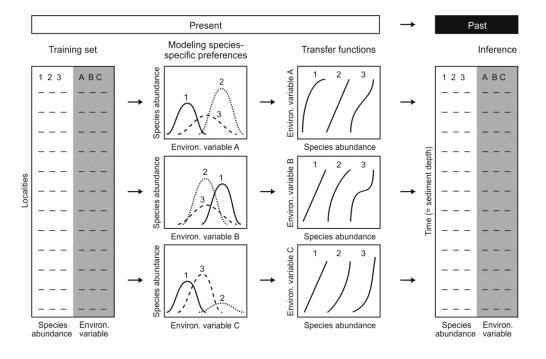
1549

1550

environmental (independent) variable and a set of response (dependent) variables (Saros et al., 2012). However, because of the often complex relationship between environmental and distributional data, these models are typically built with data from a range of modern lakes.

For ancient lakes, the training of transfer functions might be restricted to the lake itself due to the lag of analogues for endemic taxa (see also section 2.2.2.; Mackay et al., 2003). However, care is required, because the non-independency of the training and testing datasets may cause statistical problems (for details see Cohen, 2003).





**Fig. 11.** Flow of transfer function development for paleolimnological reconstructions. Species abundances (Arab numerals) and environmental variables (letters) are measured in extant assemblages. These data are used to model species-specific curves of environmental preferences, which then can be utilized to develop and refine predictive functions of environment-abundance relationships using fossil assemblages from time-resolved sediment-core samples in the lake of interest (modified from Fritz et al., 1999).

Whereas it is typically straightforward to produce environmental and biological datasets from extant lakes, it is naturally more difficult to obtain the necessary fossil record from sediment cores. Of concern are site selection (i.e., drilling shallow or deep sites; see also section 2.1.1.), continuity of records, as well as data quality and resolution. The latter aspects are particularly important because they strongly affect the applicability of transfer functions. It is also important to account for diagenetic and taphonomic

processes that might mask or even mislead interpretations (see sections 2.2.1., 2.2.2.). Environmental reconstruction based on transfer functions and sediment proxies can give conflicting information for the interpretation of the same paleoenvironment (Cohen, 2003). Therefore, it is necessary to assure that there is, indeed, a causal link between the physico-chemical variable and the bioindicators' response (Juggins, 2013). Strategies have to be developed to implement uncertainty in paleolimnological reconstructions. Another challenge is the need to disentangle individual and joined effects of multiple causal factors in the species-environment relationships (Juggins, 2013). Moreover, the species-environment relationship needs to be constant over time (i.e., no niche shift; for a critical assessment of transfer functions see also Juggins, 2013). These environmental variables should cover the range of environmental variation in the particular time frame of interest.

Systematic knowledge and taxonomic concepts, in general, are major sources of misinterpretation of

Systematic knowledge and taxonomic concepts, in general, are major sources of misinterpretation of communities, meta-communities, and related ecological measures. For example, the biological relevance of morphological characters for species delimitation in the fossil record (e.g., diatoms, ostracods, mollusks) should be studied in extant analogs ideally using an integrative taxonomic approach based on phylogenetic relationships and character evolution analyses (see section 3.4.). New methods to be developed should also identify and estimate the range of effects of diagenetic and taphonomic processes on the records used for paleolimnological reconstructions (Birks et al., 2012).

Undoubtedly, we will see several technical and methodological advances in the future, including improved dating of sediment records (e.g., Shanahan et al., 2013; Zanchetta et al., 2015; see also section 2.1.5.), high-resolution datasets (Lacey et al., 2015), and high-throughput technologies (Tolu et al., 2015), allowing a more efficient production of long-term datasets that can be used for paleolimnological reconstructions (also see Seddon et al., 2014).

The application of new proxies for paleolimnological reconstructions, such as biomarkers, is rapidly increasing as the relative costs for analytical instrumentation are coming down (section 2.2.4.). By now, a broad range of proxies has been established for lacustrine sediment records. These markers allow tracing temperatures, both surface water and mean annual air temperature, and moisture supply as key climatic factors in habitat dynamics (reviewed in Castañeda and Schouten, 2011). Paleothermometry based on estimations of racemization rates of different amino acids is another direction of analytical

developments (Collins and Demarchi, 2014; see also section 2.2.6.). Further aspects of ecosystem change that can be targeted through biomarker proxy applications are photic zone anoxia or the dynamics of the terrestrial surroundings, including vegetation change, biomass burning, and soil erosion (see section 2.2.4), all of which affect the trophic state of a lacustrine ecosystem.

Despite the exiting results derived from integrating geological and biological data for paleolimnological reconstructions, there are many questions remaining how past ecosystem dynamics have shaped extant structures, resilience, and dynamics of ancient lakes. Future drilling projects might also aim at identifying early ecosystem warning signals for catastrophic regime shifts, and they may attempt to identify common environmental signals in multiple records spanning different spatial and temporal scales. Methods should be implemented that address problems of time lead and lag, conflicts between datasets derived from the various proxies used, data uncertainties, and spatial autocorrelation.

### 3.2. Consequences of environmental change: A biological diversification perspective

The often extraordinary endemic species richness and high morphological disparity of ancient lake taxa have inspired evolutionary biologists to unravel the underlying mode, tempo, and drivers of biological diversification. Increasingly, non-biologists, such as geologists and climatologists, are also interested in the balance between speciation and extinction events – the two sides of biological diversification. Their reasoning is straightforward: linking environmental and evolutionary data in space and time may help inferring and possibly even quantifying the consequences of past geological and/or climatic change. Moreover, information on past speciation and extinction events can be used to assess if and how an ecosystem can buffer such perturbations, i.e., its ecosystem resilience. Finally, an understanding of how abiotic factors have driven diversification processes in the past might help to predict the impact of future environmental changes on the biotic world under various global change scenarios (Condamine et al., 2013; Lawing and Matzke, 2014).

Indeed, integrating chronologically constrained primary geological and biological datasets from sediment cores has become a quasi-standard in interdisciplinary drilling projects. Increasingly, these data are supplemented with secondary data such as fossil or stable isotope information from outcrops (see

- sections 2.1.6., 2.2.1., 2.2.2.) or with genetic information from extant species (section 3.3.). Three main, non-exclusive objectives are of potential interest:
- i) Inferring the drivers of diversification; of concern are, for example, potential effects of changes in temperature, lake-level fluctuations, and tephra depositions on speciation and/or extinction events (e.g., Schultheiß et al., 2009; Brown et al., 2010; Wagner et al., 2014c; Jovanovska et al., 2016).
- ii) Inferring the tempo of speciation; of relevance are whether, for example, environmental perturbations affect changes in diversification rates over time and triggered radiation events (e.g., Day et al., 2008; Sherbakov, 1999; Schön and Martens, 2011; Wysocka et al., 2014).
- iii) Inferring the mode of speciation; of interest are, for example, whether intralacustrine barriers or lake level associated vicariance events have promoted allopatric speciation (Trajanovski et al., 2010;
   Koblmüller et al., 2011; Schreiber et al., 2012) or whether environmental changes opened new
   ecological niches, thus promoting adaptive radiation (e.g., Schön and Martens, 2004; Herder et al.,

2008; Young et al., 2009; Muschick et al., 2012, 2014).

- Previous studies, for example, have shown that lake-level changes in ancient lakes had very different effects on their endemic taxa. Depending on the magnitude of lake-level changes, the ecosystem resilience of the respective lake, and the resistance of its biota, these changes may have caused massive extinction events across higher taxa (e.g., Schultheiß et al., 2009, 2011), selective extinction in some but speciation in other taxa (e.g., Kroll et al., 2012; Takahashi and Moreno, 2015; Weiss et al., 2015), or no visible effect on patterns of diversification (e.g., Föller et al., 2015).
- However, linking geological and biological data from drilling projects, particularly in the context of hypothesis testing, is not always straightforward (see also section 3.4.). This issue is particularly true when secondary data are used, which are not *per se* chronologically constrained with the primary sediment core data. For example, linking a sequence of diversification events inferred from DNA phylogenies to a series of lake-phases (e.g., Kroll et al., 2012) is challenging because of uncertainties in the timing of both datasets. Furthermore, even when a correlation can be demonstrated, it does not imply causality. In addition, drilling projects largely focus on the generation of abiotic data, which may not affect tempo and mode of diversification directly. Instead, abiotic changes possibly act indirectly through biotic drivers such as changes in character states (Hansen, 2014; Cantalapiedra et al., 2014; Salzburger et

al., 2014; see also section 3.4.) or community structures (Hauffe et al., 2015). Moreover, to unravel the consequences of environmental change (*sensu* Condamine et al., 2013; Lawing and Matzke, 2014), it is not only important to understand if abiotic drivers are involved, but also to what extent. These problems, however, are not unique to scientific deep drilling projects (Rabosky and McCune, 2010).

In the following, we therefore exemplify recent developments of statistical approaches that allow testing specific hypotheses about drivers of diversification. Depending on the type of dataset to be linked in drilling projects, three categories of analyses can be distinguished.

The first set of methods (secondary + secondary datasets) is based on dated molecular phylogenies and tests for deviation from a constant diversification rate (see also section 3.3. and Morlon, 2014). In particular, the methods of Stadler (2011a, 2011b), Morlon et al. (2011), and Rabosky (2014) allow detecting distinct shifts and a non-linear time-dependence of diversification rates. These molecular data can be complemented by another set of secondary data, i.e., biotic factors hypothesized to drive diversification such as habitat use or changes in morphological character states (see also section 3.4. and the review of Ng and Smith, 2014).

The second set of methods (secondary + primary datasets) uses dated molecular phylogenies in combination with abiotic factors that can be directly obtained from the sediment core and/or the borehole. Though the idea of abiotic control on diversification ('Court Jester hypothesis'; Barnosky, 2001) is conclusive, to the best of our knowledge, only two approaches exist for testing the influence of abiotic factors on speciation and extinction events (Condamine et al., 2013; Cantalapiedra et al., 2014). The method of Cantalapiedra et al. (2014), for example, enables the identification of the relative importance of abiotic versus biotic drivers, their consequences on diversification rates, and the change of rates over time. Previous studies have indicated an interplay of present-day abiotic factors, such as area and depth of the African Great Lakes, and biotic characteristics, such as mating behavior, in determining the probability of cichlid lineages to form intralacustrine species flocks (Wagner et al., 2012).

The third set of methods (primary + primary datasets) for inferring drivers of biological diversification uses dated origination and extinction events obtained from fossils, their biotic features, and abiotic conditions. The estimation of diversification rates based on fossil occurrence including taphonomic uncertainties is constantly improving (Foote, 2000), and the influence of abiotic drivers on

these rates can be assessed using standard regression techniques (e.g., Neubauer et al., 2015). However, an alternative framework suggested by Silvestro et al. (2014) enables a simultaneous inference of diversification rates and identifies how these rates are shaped over time by biotic or abiotic factors. This allows including various factors such as morphological changes, standing species richness for diversity-dependent diversification, and environmental changes.

Whereas these three sets of methods have largely improved our ability to test evolutionary hypotheses based on data derived from interdisciplinary deep drilling projects, they all share the same major limitations and pitfalls:

- i) Typically only the influence of a single abiotic or biotic driver of diversification can be estimated due to the current lack of tests for multiple drivers (Rabosky and McCune, 2010; Morlon, 2014).
- ii) Most analyses require a large set of species for correctly identifying the effect of a driver (Davis et al., 2013). Though many ancient lake species flocks are relatively species rich, the statistical power for smaller flocks might not be sufficient. For such cases, simulations have been suggested (Rabosky and Goldberg, 2015). Another option to increase the power is to test for a common signal across species groups by combining the phylogenetic information from several species flocks (i.e., phylogenetic meta-analyses; Adams, 2008).
- iii) Constraining primary and secondary datasets from drilling projects is often challenging because they are independently dated. Moreover, the dating uncertainties of primary datasets from sediment cores (see section 2.1.5.) may be lower by orders of magnitudes than those of some secondary datasets (Wilke et al., 2009; see also section 3.3.).
- iv) Environmentally-triggered diversification events frequently occur with a time lag (Stadler, 2011b; Dynesius and Jansson, 2014), making a direct link of geological and biological datasets difficult. A solution for this problem could potentially come from the field of epidemiology where the spatial extent and duration of disease outbreaks and their causes are analyzed (e.g., Liang et al., 2010). In interdisciplinary drilling projects, similar approaches (e.g., marked point pattern analyses; Ripley, 1976) could be used to identify abiotic drivers and the temporal extent of their influences on species diversification.
- v) The ability to estimate extinction rates based on phylogenies remains difficult (Rabosky, 2010) and

the incorporation of the fossil record has been advocated (Quental and Marshall, 2010). However, as macrofossils are rare in sediment cores (section 2.2.1), statistical approaches would need to be applied that enable inferring extinction rates based on phylogenies alone (e.g., Morlon et al., 2011).

vi) Another problem involves the suitability of the model taxa studied. Many ancient lakes harbor a high number of endemic species, often with diverse niches and different life styles (e.g., benthic vs. planktonic and generalist vs. specialist). However, baseline studies are necessary to verify that the candidate taxa, indeed, represent suitable model systems for the questions of interest in terms of, for example, monophyly and species richness (for details of sampling requirements and potential sampling biases see section 3.3.).

17201721

1722

1723

1724

1725

1726

1727

1728

1729

1730

1731

1732

1733

1734

1735

1736

1737

1738

1719

1711

1712

1713

1714

1715

1716

1717

1718

In general, the candidate abiotic and biotic drivers to be studied in interdisciplinary deep drilling projects have to be selected based on the specific scientific objectives. Apart from 'standard' abiotic factors such as lake-level changes, desiccation, and salinization events, parameters such as temperature and productivity (Condamine et al., 2013) have been proposed to influence diversification events and rates. Biotic drivers might be even more diverse. The underlying mechanisms and causality of some biotic drivers are well understood (e.g., the pharyngeal jaw of cichlids, Salzburger et al., 2014; depth preferences, Stelbrink et al., 2015), whereas the influence of species richness and composition on diversification is controversially discussed (e.g., Day et al., 2008; Harmon and Harrison, 2015; Hubert et al., 2015; Rabosky and Hurlbert, 2015). Also, the timeframe of evolution has to be considered when linking geological and biological datasets. Some ancient lakes such as lakes Baikal (e.g., Müller et al., 2001) and Ohrid (e.g., Albrecht and Wilke, 2008) are considered to harbor many old species or groups of species. Other lakes, though being old, experienced a series of major environmental perturbations, and the respective endemic species are often comparably young. Examples are Lake Malawi (e.g., Genner et al., 2007), the Caspian Sea (e.g., Dumont, 1998), and Lake Titicaca (e.g., Benavides, 2005; Kroll et al., 2012). Due to the young age of many taxa and problems of incomplete lineage sorting (for details see section 3.3.), phylogenetic relationships may be difficult to ascertain. In such cases, the use of primary data, such as fossils from the sediment core, is recommended for the study of old and/or long-term diversification processes, though sufficient data are rarely available.

### 3.3. Molecular dating

1739

1740

1741

1742

1743

1744

1745

1746

1747

1748

1749

1750

1751

1752

1753

1754

1755

1756

1757

1758

1759

1760

1761

1762

1763

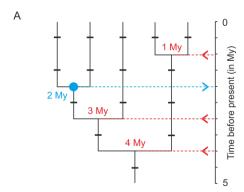
1764

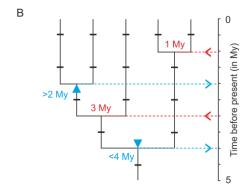
1765

The ability to reconstruct older evolutionary events based on aDNA (see section 2.2.6.) remains limited. However, the lack of aDNA may be compensated for using DNA information from extant specimens. During organismal evolution, mutations become fixed over time (= substitutions) in the genome. Comparing these substitutions using DNA sequences of individuals that share a common ancestor may allow to reconstruct past evolutionary events, potentially driven by ecological, environmental, and/or geological processes (sensu Avise, 2000). A large ancestral population of lacustrine animals may, for example, become separated into two geographically separated subpopulations due to a severe lake-level lowstand. These resulting subpopulations might then evolve independently. After time, the two subpopulations thus become genetically distinct and potentially even new species. By comparing the substitutional patterns of the extant subpopulations/species using statistical approaches, the genetic structure of the common ancestor of these populations/species at the time of population subdivision (= 'most recent common ancestor') can be reconstructed. Under certain conditions, these divergence events might be time-calibrated using a methodology called molecular dating. This approach is based on the molecular clock hypothesis (Zuckerkandl and Pauling, 1965), which relates nucleotide or amino acid substitutions to time. In other words, knowing the number of substitutional differences between extant populations/species may allow for calculating divergence time and thus the age of the underlying event that potentially drove the separation of the ancestral population. Today, molecular dating is widely used in evolutionary biology to infer such past evolutionary events. However, the accuracy and even the applicability of molecular dating have long been subject to controversy (e.g., Takahata, 2007; Wilke et al., 2009; Ho, 2014; Ho and Duchêne, 2014). Substitution rates may, for example, vary among taxa, with life history traits, and/or over time, making a precise dating of evolutionary events challenging. They are gene-specific and highly sensitive to problems such as incomplete lineage sorting and substitutional saturation. Moreover, results from molecular dating analyses can easily be misinterpreted if, for example, the sampling design of extant species is insufficient (e.g., Wilke, 2004; Wilke et al., 2009; Friedman et al., 2013). For most of these problems, test statistics and mathematical solutions are available, which have made molecular dating statistically sound.

However, a problem that continues to exist is that the molecular clock has to be calibrated in order to be able to calculate absolute times. This can be done using calibration points or bounds from externally derived dates such as ages of fossil occurrences and biogeographical events (e.g., vicariance events resulting from the closure of the Isthmus of Panama or the Mediterranean Salinity Crisis; Ho et al., 2015). Alternatively, calibration can be achieved via external clock rates that are gene- and often also taxon- or trait-specific (reviewed in Wilke et al., 2009). All of these different calibration methods have in common that uncertainties introduced by the calibration process often far outcompete mathematical problems with the clock approach.

The two main approaches that are currently used for molecular dating are molecular clock and coalescence analyses. The former typically calculates divergence times between species or groups of species by estimating the number of substitutions that occurred along the respective branches of a phylogenetic tree (Fig. 12). The latter models the timing of demographic and spatial expansion events of populations (e.g., mismatch analyses; Rogers and Harpending, 1992), or past changes in population sizes (e.g., Bayesian Skyline Plots; Ho and Shapiro, 2011).





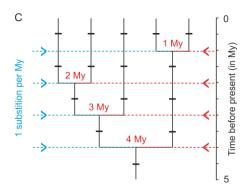


Fig. 12. Methods for calibrating molecular clock trees. Substitutions along the branches of a phylogenetic tree are shown as black rectangles. A) Calibration with point(s) from externally derived dates. In this example, the known age of a divergence event (blue circle and blue dashes line) is used to estimate the timing of three other divergence events in the tree (red dashed lines). B) Calibration with bounds from externally derived dates. In this example, the known minimum and maximum ages of two divergence events (upward and downward pointing blue arrows, respectively, and blue dashes lines) are used to estimate the timing of two other divergence events in the tree (red dashed lines). C) Calibration with a known external molecular clock rate. In this example, a fixed external clock rate of 1 substitution per My and derived depth of nodes in the tree (blue dashed lines) are used to calculate absolute divergence ages (red dashed lines). For reasons of clarity, error bars of calibration uncertainties are not shown.

Both molecular clock and coalescence analyses have been used extensively in ancient lake studies including lakes Baikal (e.g., Sherbakov, 1999; Koskinen et al., 2002; Fazalova et al., 2010), Tanganyika (e.g., Nevado et al., 2013; Koblmüller et al., 2015), Malawi (e.g., Genner et al., 2010; Schultheiß et al., 2011), and Titicaca (e.g., Kroll et al., 2012). However, despite the high potential of molecular clock approaches, as yet there are only few examples for the application of molecular dating in ancient lake drilling projects. Wagner et al. (2014b), for example, found a temporal correspondence between a lakelevel low stand in Lake Prespa on the Balkan as inferred from sediment-core data, the Late Pleistocene Toba eruption, and a spatial expansion in the lake's most abundant mussel species. Moreover, Föller et al. (2015) used lineages-through-time plots (i.e., a visualization of the number of accumulated evolutionary lineages over time inferred from molecular clock analyses; Harvey et al., 1994) and diversification-rate analyses in an attempt to link major environmental events inferred from the deep drilling project in Lake Ohrid to changes in diversification rates of endemic species. Certainly, molecular clock analyses will gain more importance in future deep drilling projects. However, given the 'vagaries' (Ayala, 1997) of the molecular clock, we recommend a careful planning of molecular dating approaches. This concerns the choice of methods, molecular markers, calibration means, and taxa. The latter requires especially thorough planning because sampling in ancient lakes can be expensive and time consuming, and incomplete sampling may bias molecular dating results. As a rule of thumb, molecular clock analyses in ancient lakes work best with large, monophyletic groups of endemic species – so-called species flocks (e.g., Schön and Martens, 2004). They typically evolved within the lake and thus are likely to reflect its environmental, ecological, and geological history. Research on the behavior of the clock, calibration means, and data basis is continuing at high pace. Of interest for drilling projects in ancient lakes are, for example, newly developed models that enable improved fossil calibrations (e.g., Heath et al., 2014; Gavryushkina et al., 2015). However, notwithstanding the progress that will be made in the future, confidence intervals of molecular dating results will likely remain wide. It is therefore important to consider these uncertainties in all conclusions made based on molecular clock or coalescence approaches in order to avoid misinterpretations (reviewed in Hipsley and Müller, 2014; Warnock et al., 2015).

1794

1795

1796

1797

1798

1799

1800

1801

1802

1803

1804

1805

1806

1807

1808

1809

1810

1811

1812

1813

1814

1815

1816

1817

1818

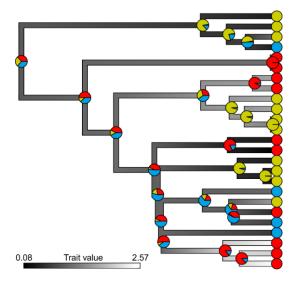
1819

### 3.4. Tracing character evolution

Understanding character (= 'trait') evolution of a species' individual characters over time, such as changes in morphological/anatomical traits, ecological niches, functional roles in ecosystems, reproductive modes, or changes in geographic distributions, is of great relevance for linking geological and biological histories in ancient lakes. Tracing character evolution ideally involves groups of species that originated within the lake (species flocks) and which are comparatively old, thus allowing for inferring character evolution along the lake's entire geological history.

Studies of character evolution can be done utilizing two main approaches. The first involves the direct observation of character-state change using chronological fossil information, often supplemented with other primary information obtained from the sediment cores. Examples include stratigraphic series of gastropods (Williamson, 1981; Van Bocxlaer and Hunt, 2013) and diatoms (e.g. Khursevich, 2006). However, continuous, high quality fossil information is typically not available (see section 2.2.1.) or only for selected groups of microfossils (section 2.2.2.). In the latter case, secondary data have to be used, i.e., information on characters states of extant species together with a hypothesis about their evolutionary relationships (typically a phylogenetic tree).

There are two particular interests in tracing character evolution along a phylogenetic tree. The first involves 'ancestral state reconstruction', i.e., the reconstruction of either categorical or continuous character states back in time (sometimes also referred to as 'character mapping' or 'character optimization'; see Fig. 13).



**Fig. 13.** Tracing character ('trait') evolution along a phylogeny. Either categorical (pie charts) or continuous (grey-step gradient) character states can be estimated along the branches of a phylogeny solely based on trait information of extant species. Uncertainties of character tracing are here exemplified for the categorical states by the proportions of the pie charts, but uncertainty can also be estimated for continuous traits.

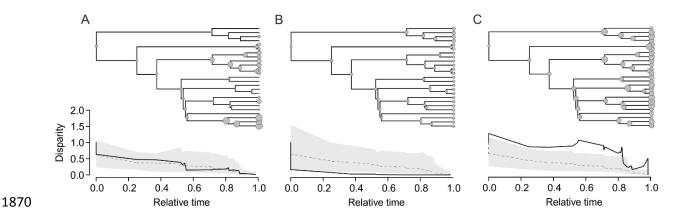
The second interest concerns modeling tempo (i.e., trait divergence per time) and mode (e.g., adaptive, non-adaptive, divergence, convergence) of mainly continuous character evolution. The underlying assumption is that these two parameters might not be constant over time but are potentially driven by extrinsic factors (*sensu* Schluter, 2000; Coyne and Orr, 2004). This assumption offers the possibility to test the effects of geological, climatic, and/or environmental changes in ancient lakes inferred from sediment cores on species traits over time using specific models. Thereby, a major goal of interdisciplinary deep-drilling projects can be addressed – understanding the consequences of environmental change for the biotic evolution of ancient lake taxa as well as the capacity of an ancient lake to buffer such perturbations.

Three testable models are particularly useful for ancient lake studies (Fig. 14). The simplest model ('Brownian motion'; Edwards and Cavalli-Sforza, 1964), assumes a constant trait mean of species over time, which would indicate that extrinsic factors have no effect on character evolution (Fig. 14A).

Because of its neutral characteristic, it is often used as null model to compare to empirical data.

The 'early burst model' assumes that character variance decreases exponentially with time (Blomberg et al., 2003; Harmon et al., 2010; Fig. 14B). It can, for example, be used to test whether the formation of an ancient lake triggered the onset of adaptive radiations (*sensu* Schluter, 2000). The third, the 'Hansen model', allows species to be influenced by past environmental events but assumes that the trait mean adapts to an optimum over time (Fig. 14C; Hansen, 1997). This model focusses on the relationship between environment and the pull towards an optimal character state ('selection'; see Hansen, 2014).

Potential changes over time in tempo and mode of character evolution can be visualized by disparity-through-time plots (Harmon et al., 2003; see Muschick et al., 2012 for an example from Lake Tanganyika), displaying mean pairwise differences of traits among all species of one clade that is present at a particular moment in time (Fig. 14).



**Fig. 14.** Simulation of three modes (A–C) of trait evolution (grey circles) showing their signatures in the respective disparity-through-time plots (trait divergence  $\sigma^2 = 0.3$ ). Observed traits at the tips of the phylogeny are used to estimate the 95% confidence interval over time (grey area). Deviation of the observed disparity (solid black line) from this expectancy may indicate periods of environmental influence on evolution or changes in selection strength. A) Brownian motion, which is a model of phylogeny-wide stasis in trait mean and the null expectancy in evolutionary studies. B) Early burst of trait evolution with decreasing trait variance over time. C) Hansen model of trait evolution with trait mean approaching an optimum.

However, tracing character evolution is subject to several pitfalls and challenges. Phylogeny-based analyses of character evolution through time can be biased as morphological exuberant species may be more prone to extinction (Huang et al., 2015). The effects of missing extinct species on phylogeny-based character analysis has not been studied comprehensively yet (but see Albert et al., 2009; Slater et al., 2012). However, fossil species may provide complementary insights into character evolution (e.g., Van Bocxlaer and Hunt, 2013; Benson et al., 2014) and could be used to fine-tune or even verify models of character evolution (Betancur-R et al., 2015). Another challenge is that information on species traits and detailed information on morphology, ecological attributes, and distribution of the taxa of concern is often sparse. Quality issues include sampling completeness, taxonomic coverage, the presence of cryptic species, and DNA marker choice, all affecting the quality of phylogenetic trees (node support, resolution) and subsequent state reconstructions (ambiguous states).

Examples of tracing character evolution in ancient lakes include studies on the effect of lake origin on changes in morphological traits. Gonzalez-Voyer and Kolm (2011), for example, showed two periods of increased morphological disparity in Lake Tanganyika, the older was related to the initial colonization

after lake origination but the younger one could not be explained by limnological history. Tracing character evolution was also used to infer trophic specialization and coloration patterns of endemic invertebrates of the ancient Malili Lakes of Sulawesi, Indonesia (von Rintelen et al., 2004, 2010) and to uncover convergent evolution in ancient lakes (e.g., Meixner et al., 2007; Young et al., 2009). The latter phenomenon has been puzzling evolutionary biologists for years (e.g., Mahler et al., 2013) and might be of eminent importance for the interpretation of fossil records from sediment cores. Other applications include reconstructing the colonization history of ancient lakes over time (e.g., Van Bocxlaer et al., 2015; Daniels et al., 2015), habitat or niche occupation of ancient lake species such as the colonization of rocky habitats in Lake Tanganyika by cichlids (Koblmüller et al., 2004), or the bathymetric range evolution of limpet gastropods in lakes Baikal (Stelbrink et al., 2015) and Ohrid (Albrecht et al., 2006). From a methodological point of view, there are three trends in tracing character evolution that might be of importance for future deep drilling projects. First, phylogenetic uncertainties (Sorenson et al., 2014; Shi and Rabosky, 2015) and character variance caused by measurement errors or intraspecific variation (Revell, 2012; Clavel et al., 2015) need to be considered. Second, shifts in the tempo (i.e., different rates of trait divergence; Eastman et al., 2011; Thomas and Freckleton, 2012) or mode (e.g., from neutral divergence to adaptation; Clavel et al., 2015) of character evolution over time are to be identified, which may help mitigating erroneous ancestral state reconstruction (King and Lee, 2015). Third, characters may not evolve independently of each other but co-vary or even constrain one another. Therefore, multivariate evolutionary models that simultaneously use a set of characters with several states each are being designed (Freckleton, 2012; Mahler et al., 2013; Adams and Collyer, 2015; Clavel et al., 2015). Whereas most earlier attempts did not integrate geological and evolutionary data from ancient lakes at once, such integration is becoming increasingly important in analyses of character changes. Integrated approaches allow to test whether geological or environmental changes previously inferred from deep drilling campaigns had an effect on patterns of character change in extant species (e.g., Danley et al., 2012; Van Bocxlaer and Hunt, 2013; Lyons et al., 2015; Stelbrink et al., 2015). Potential drivers of previously inferred changes in species traits can also be studied with data that are subsequently generated from deep drilling campaigns (e.g., von Rintelen et al., 2010 for Lake Towuti and Trajanovski et al.,

1894

1895

1896

1897

1898

1899

1900

1901

1902

1903

1904

1905

1906

1907

1908

1909

1910

1911

1912

1913

1914

1915

1916

1917

1918

1919

1920

1921

2010 for Lake Ohrid).

For future deep drilling campaigns, we expect to see more explicit attempts to link geological and biological histories. As more phylogenetic data become available, future comparative analyses across taxa will help shed light on general evolutionary processes in ancient lakes that affect entire communities (e.g., Salzburger et al., 2014). If common temporal signals in phylogenies can be detected (e.g., simultaneous character or rate changes across taxa; O'Meara et al., 2006), a more straightforward link between environmental changes and evolutionary patterns may be established. These signals could also help to understand the biological consequences of environmental change in ancient lakes, even when fossil information is absent.

## 4. Conclusions

- 1) Over the past years, scientific drilling projects in ancient lakes became increasingly interdisciplinary and have intensified the use of secondary data, i.e., data obtained independently of the drilling operation. Comprehensive interdisciplinary projects enable a more holistic view on scientific problems and provide excellent opportunities for hypothesis-driven research.
- 2) One of the most challenging tasks for answering novel research questions in deep drilling projects is to link diverse datasets with different resolutions, different data qualities, and potentially different age uncertainties to solve complex problems.
- 3) Careful consideration of drill sites and drilling strategies are a prerequisite to optimize the chances that the goals of a deep drilling project can be reached. Meticulous preparation, including the collection of site-specific information from pilot studies may serve to construct a strategy for collecting primary and secondary data that can then be evaluated against scientific objectives, budget, logistic requirements, and the available time.
- 4) Accurate subsampling and data interpretation requires a full tracking record of the core. Moreover, sediment subsampling should be coordinated and samples should, whenever possible, be taken from the same sample depth to aid data integration.
- 5) Data analyses should be hierarchically structured. As studies from long records are very laborious and time-consuming, the first target should be to produce low/medium resolution data. Only then,

high-resolution analyses are to be conducted.

1961

1962

1963

1964

1965

1966

1967

1968

1969

1970

1971

1972

- Though many new methods and analyses (e.g., analysis of isotopes in organic materials, high throughput image analyses and high throughput DNA sequencing, low-concentration biomarker analyses, studies of ancient amino acids and ancient DNA, molecular dating) are of high potential for integrating diverse datasets, their weaknesses in terms of resolution, quality of data, and practicability have to be considered.
- Whereas the physical linkage of primary information obtained from sediment cores is, in most cases, straightforward due to the chronological constraints on the data, integrating secondary data and/or interpretations into a consistent representation of the natural history of ancient lakes remains challenging.
- Moreover, in most previous deep drilling projects, geological and biological data were linked empirically. However, recent statistical developments enable a better mathematical integration of diverse types of datasets and the testing of hypotheses based on specific null models.
  - 9) For future deep drilling campaigns we expect to see more explicit attempts to statistically link geological and biological histories aided by methodological advances in data generation (e.g., automated methods of fossil retrieval, visualization and identification) and data analyses (e.g., a better integration of uncertainties in age-depth calculations).
  - 10) Interdisciplinary projects should integrate earth and life scientists, statisticians, and modelers in the planning phase, to establish clear communication strategies, to align interests, and to discuss data requirements.
  - 11) Finally, the interdisciplinary character of modern deep drilling projects not only requires a constant adaptation to methodological innovations, but also targeted scientific training components. Therefore, thematic workshops, network training events and/or field schools, particularly for early stage researchers, should be an integrative part of interdisciplinary deep drilling campaigns.

## 1973 Glossary

1974	Accommodation space: Available space for accumulation of sediments.
1975	Adaptive radiation: Rapid diversification of species accompanied by adaptation into various niches. The
1976	term is used both to describe an evolutionary process as well as the result of this process.
1977	Age-depth model: Synthetic model that explains the relationship between sediment depth and sediment
1978	age in depositional environments.
1979	Allopatric speciation (= geographical speciation): Speciation due to the evolution of (geographical)
1980	reproductive barriers in populations that prevent or interfere with gene flow.
1981	Amino acid racemization: Spontaneous reaction describing the interconversion between the chiral forms
1982	of an amino acid.
1983	Aminostratigraphy: Relative dating framework based on the extent of amino acid racemization in
1984	subfossil biominerals.
1985	Anagenesis: Directional evolutionary change from an ancestor species to a descendant species without
1986	lineage splitting (also see chronospecies).
1987	Ancestral polymorphism: The amount of heterogeneity that is present in an ancestral population prior to
1988	the separation of the descending species.
1989	Ancestral state reconstruction: Reconstruction of ancestral phenotypic or genetic states of species along
1990	a phylogenetic tree based on information of extant taxa.
1991	Ancient lake: A lake that has continuously existed for > 100 ky or even > 1 My. The meaning of the term
1992	is not universally accepted. Some authors use this term synonymously with 'long-lived lake'. Others
1993	use the term ancient lake only for extant long-lived lakes.
1994	Ancient lake species flock: Species rich, monophyletic group of endemic taxa that typically evolved
1995	within the lake (i.e., intralacustrine).
1996	Bioindicator: Extant species that are used to infer the present ecological conditions of an ecosystem.
1997	Biomarker, sedimentary: Source-specific organic molecules ('molecular fossils').
1998	Biovolume accumulation rate: Diatom concentration divided by sediment accumulation rate and
1999	corrected for size differences between taxa.

2000 Borehole logging: Process of measuring physical, chemical, and structural properties of penetrated 2001 geological formations using logging tools that are lowered into a borehole on a wireline cable. 2002 Bottleneck, genetic: Sudden decrease in population size, which potentially reduces the genetic variation 2003 within a population. 2004 Coalescence analyses: Population genetic analyses that relate patterns of genetic diversity in an extant 2005 population to its demographic history. 2006 Chronospecies: Arbitrary divisions of a single evolutionary lineage, defined on the basis of 2007 morphological change within the lineage (also see anagenesis). 2008 Cladogenesis: Evolutionary branching of an ancestor species into two or more descendant species. 2009 Composite core: Layer-to-layer correlation of core segments from multiple boreholes drilled at the same 2010 drill site, i.e., best-case scenario of a continuous, undisturbed sediment profile. 2011 Convergence: Similarities that have arisen independently in two or more organisms that do not share a 2012 common ancestry. 2013 Cyclostratigraphy: Study of stratigraphic records of astronomically forced climate cycles. 2014 Depocenter: Location of the thickest deposit in a sedimentary basin. 2015 Divergence time: Time since separation of descendent taxa from a most recent common ancestor. Endemism: Characteristic of a taxon that is restricted to a geographic location (such as an ancient lake). 2016 2017 Evolution, biological: Change in heritable traits of populations from generation to generations. 2018 Evolution, biotic: Gradual change in the structure, composition, or dynamics of biological objects or 2019 systems. 2020 Evolution, geological: Gradual change in the structure, composition, or dynamics of geological objects or systems. 2021 2022 Global benthic isotope stack: Stack of 57 benthic marine  $\delta^{18}$ O records reflecting global ice volume and 2023 deep ocean temperature for the past 5.3 My, often used as stratigraphic reference record. 2024 *Hiatus*: Discontinuity ('break') in the stratigraphic succession. 2025 Incomplete lineage sorting: Phenomenon that not all genetic lineages are segregated at the time of 2026 species splitting. 2027 Interdisciplinarity: Integration of two or more scientific disciplines.

- 2028 Intralacustrine: Within a lake.
- 2029 Lineages-through-time plot: Plot showing the accumulation of lineages through time in a time-calibrated
- phylogeny.
- 2031 *Lake proper*: Lake body excluding peripheral water bodies or effluents/affluents.
- 2032 Long-lived lake: A lake that has continuously existed for > 100 ky or even > 1 My. Some authors use this
- term synonymously with the term 'ancient lake'.
- 2034 *Macrofossils*: Remains of organisms from the remote past large enough to be visible without a
- 2035 microscope.
- 2036 Magnetic susceptibility: A measure of the degree of magnetization of a material after the application of a
- 2037 magnetic field.
- 2038 *Microbiome*: It refers to the entire microbial population within a specific environmental niche.
- 2039 *Microfossils*: Microscopically small remains of organisms from the remote past.
- 2040 *Molecular clock*: A concept that correlates number of nucleotide or amino acid substitutions (i.e.,
- 2041 mutations fixed in the genome) to time.
- 2042 *Multidisciplinarity*: Concurrent combination of two or more scientific disciplines.
- 2043 *Phylogenetic tree*: Graphical representation of evolutionary (genealogical) relationships of several
- species or other units, which are assumed to have a common ancestor.
- 2045 *Pollen rain*: The cloud of airborne pollen produced by plants.
- 2046 *Proxy*: Measured variable used to model or generate the value of a variable that is typically more
- 2047 difficult to obtain.
- 2048 *Radiation, evolutionary*: Event of rapid cladogeneses.
- 2049 Relaxed clock: A dating approach that relaxes the assumption of a single substitution rate within a
- phylogeny and allows rates to vary across the branches.
- 2051 Resilience, ecosystem: Ability of an ecosystem to resist disturbances.
- 2052 *Speciation*: Evolutionary process leading to new species.
- 2053 Species flock: In ancient lakes, monophyletic group of endemic species that evolved intralacustrine.
- 2054 *Stable isotope*: An isotope of an element that does not tend to decay over time.
- 2055 Substitution rate: Here used in terms of number of fixed mutations per site and time unit.

Subsurface biosphere: Term used to designate the active microbial life in lacustrine sediments in analogy to deep biosphere that refers to the marine environment. Tephra: Pyroclastic material ejected from a volcano including fragmented rocks and smaller particles. *Trait*: An inherited morphological, molecular, or ecological characteristic of a species. Trait-specific clock: A single molecular clock rate of a specific gene that can be assigned to a range of taxa that share similar biological and life history characteristics that are supposedly affecting rate heterogeneity. Transfer functions, paleoecological: Models that correlate modern species assemblages and their environmental characteristics to fossil assemblages for reconstructing past environmental conditions. Watershed: Catchment area of a drainage basin.

## Acknowledgements

This work was supported by German Research Foundation (DFG) grants WA 2109/11, WI 1902/7, WI1902/13, and AL 1076/6, 9 to B. Wagner, T. Wilke, and C. Albrecht, respectively, by the European Commission, Marie Skłodowska-Curie Action Innovative Training Network 642973 'Pontocaspian Rise and Demise (PRIDE)' to F. Wesselingh and T. Wilke, by an Alexander von Humboldt Fellowship to B. Van Bocxlaer, by Swiss National Science Foundation (SNSF) grants 20FI21\_153054/1 and 200021\_153053/1 awarded to H. Vogel and D. Ariztegui as well as SNSF grants 200020-119931/2, 200021-132529 and 200020-149221/1 to D. Ariztegui. Many of the results presented here have been possible through the financial support of various ICDP-sponsored projects. We also thank the editor and two anonymous referees for valuable and constructive comments that significantly improved the paper.

## 2077 **References**

- 2078 Abarca, N., Jahn, R., Zimmermann, J., Enke, N., 2014. Does the cosmopolitan diatom *Gomphonema parvulum*
- 2079 (Kützing) Kützing have a biogeography? PLoS ONE 9, e86885.
- 2080 http://dx.doi.org/10.1371/journal.pone.0086885.
- Adams, D. C., Collyer, M. L., 2015. Permutation tests for phylogenetic comparative analyses of high-dimensional
- shape data: What you shuffle matters. Evolution 69, 823-829. http://dx.doi.org/10.1111/evo.12596.
- 2083 Adams, D. C., 2008. Phylogenetic meta-analysis. Evolution 62, 567-572. http://dx.doi.org/10.1111/j.1558-
- 2084 5646.2007.00314.x.
- Aichner, B., Feakins, S. J., Lee, J. E., Herzschuh, U., Liu, X., 2015. High-resolution leaf wax carbon and hydrogen
- isotopic record of the late Holocene paleoclimate in arid Central Asia. Clim. Past 11, 619-633.
- 2087 http://dx.doi.org/10.5194/cp-11-619-2015.
- Albert, J. S., Johnson, D. M., Knouft, J.H., 2009. Fossils provide better estimates of ancestral body size than do
- 2089 extant taxa in fishes. Acta Zool. 90, 357-384. http://dx.doi.org/10.1111/j.1463-6395.2008.00364.x.
- 2090 Albert, P. G., Hardiman, M., Keller, J., Tomlinson, E. L., Smith, V. C., Bourne, A. J., Wulf, S., Zanchetta, G.,
- Sulpizio, R., Müller, U. C., Pross, J., Ottolini, L., Matthews, I. P., Blockley, S. P. E., Menzies, M. A., 2015.
- Revisiting the Y-3 tephrostratigraphic marker: a new diagnostic glass geochemistry, age estimate, and details on
- its climatostratigraphical context. Quat. Sci. Rev. 118, 105-121.
- 2094 http://dx.doi.org/10.1016/j.quascirev.2014.04.002.
- Albrecht, C., Trajanovski, S., Kuhn, K., Streit, B., Wilke, T., 2006. Rapid evolution of an ancient lake species
- flock: freshwater limpets (Gastropoda: Ancylidae) in the Balkan Lake Ohrid. Organisms Diversity & Evolution
- 2097 6, 294-307.
- Albrecht, C., Wilke, T., 2008. Ancient Lake Ohrid: biodiversity and evolution. Hydrobiologia 615: 103-140.
- Allentoft, M. E., Collins, M., Harker, D., Haile, J., Oskam, C. L., Hale, M. L., Campos, P. F., Samaniego, J. A.,
- Gilbert, M. T., Willerslev, E., Zhang, G., Scofield, R. P., Holdaway, R. N., Bunce, M., 2012. The half-life of
- DNA in bone: measuring decay kinetics in 158 dated fossils. Proc. R. Soc. Lond. B 279, 4724-4733.
- 2102 http://dx.doi.org/10.1098/rspb.2012.1745.
- Anderson-Carpenter, L. L., McLachlan, J. S., Jackson, S. T., Kuch, M., Lumibao, C. Y., Poinar, H. N., 2011.
- Ancient DNA from lake sediments: bridging the gap between paleoecology and genetics. BMC Evol. Biol. 11,
- **2105** 30.

- 2106 Ariztegui, D., Thomas, C., Vuillemin, A., 2015. Present and future of subsurface biosphere studies in lacustrine
- sediments through scientific drilling. Int. J. Earth Sci. (Geol. Rundsch.) 104, 1655-1665.
- 2108 http://dx.doi.org/10.1007/s00531-015-1148-4.
- 2109 Avise, J. C., 2000. Phylogeography. The history and formation of species. Harvard University Press, Cambridge,
- 2110 Massachusetts, USA & London, U.K.
- 2111 Ayala, F. J., 1997. Vagaries of the molecular clock. P. Natl. Acad. Sci. USA 94, 7776-7783.
- Barnosky, A. D., 2001. Distinguishing the effects of the Red Queen and Court Jester on Miocene mammal
- evolution in the northern Rocky Mountains. J. Vertebr. Paleontol. 21, 172-185.
- Battarbee, R. W., 1986. Diatom analysis. In: Berglund, B. E. (Ed.), Handbook of Holocene palaeoecology and
- palaeohydrology. John Wiley & Sons, Chichester, pp. 527-570.
- 2116 Baumgarten, H., Wonik, T., 2014. Cyclostratigraphic studies of sediments from Lake Van (Turkey) based on their
- 2117 uranium contents obtained from downhole logging and paleoclimatic implications. Int. J. Earth Sci., 1-16.
- Baumgarten, H., Wonik, T., Tanner, D. C., Francke, A., Wagner, B., Zanchetta, G., Sulpizio, R., Giaccio, B.,
- Nomade, S., 2015. Age-depth model of the past 630 kyr for Lake Ohrid (Macedonia/Albania) based on
- 2120 cyclostratigraphic analysis of downhole gamma ray data. Biogeosci. 12, 7453-7465.
- 2121 http://dx.doi.org/10.5194/bg-12-7453-2015.
- 2122 Bell, M. A., Travis, M. P., Blouw D. M., 2006. Inferring natural selection in a fossil threespine stickleback.
- 2123 Paleobiology 32, 446-464.
- Bell, M. A., Sadagursky, M. S., Baumgartner J. V., 1987. Utility of lacustrine deposits for the study of variation
- within fossil samples. Palaios 2, 455-466.
- Benavides, E., 2005. The *Telmatobius* species complex in Lake Titicaca: applying phylogeographic and coalescent
- approaches to evolutionary studies of highly polymorphic Andean frogs. Monogr. Herpetol. 7, 167-185.
- Benson, R. B. J., Campione, N. E., Carrano, M. T., Mannion, P. D., Sullivan, C., Upchurch, P., Evans, D. C., 2014.
- 2129 Rates of Dinosaur Body Mass Evolution Indicate 170 Million Years of Sustained Ecological Innovation on the
- 2130 Avian Stem Lineage. PLoS Biol. 12, e1001853. http://dx.doi.org/10.1371/journal.pbio.1001853.
- 2131 Berglund, B. E., Ralska-Jasiewiczowa, M., 1986. Pollen analysis and pollen diagrams. In: Berglund, B. E. (Ed.),
- Handbook of Holocene Palaeoecology and Palaeohydrology. John Wiley & Sons, Chichester, pp. 455-496.
- 2133 Bergner, A. G. N., Trauth, M. H., 2004. Comparison of the hydrological and hydrochemical evolution of Lake
- Naivasha (Kenya) during three highstands between 175 and 60 kyr BP. Palaeogeogr. Palaeoclimatol.
- 2135 Palaeoecol. 215, 17-36. http://dx.doi.org/10.1016/j.palaeo.2004.07.033.

- 2136 Berke, M. A., Johnson, T. C., Werne, J. P., Grice, K., Schouten, S., Sinninghe Damsté, J. S., 2012. Molecular
- records of climate variability and vegetation response since the Late Pleistocene in the Lake Victoria basin, East
- 2138 Africa. Quat. Sci. Rev. 55, 59-74.
- Bertini, A., 2010. Pliocene to Pleistocene palynoflora and vegetation in Italy: State of the art. Quat. Int. 225, 5-24.
- 2140 Betancur-R, R., Ortí, G., Pyron, R. A., 2015. Fossil-based comparative analyses reveal ancient marine ancestry
- erased by extinction in ray-finned fishes. Ecol. Lett. 18, 441-450. http://dx.doi.org/10.1111/ele.12423.
- Birks, H. H., Birks, H. J. B., 2000. Future uses of pollen analysis must include plant macrofossils. J. Biogeogr. 27,
- **2143** 31-35.
- Birks, H. H., Birks, H. J. B., 2006. Multi-proxy studies in palaeolimnology. Veg. Hist. Archaeobot. 15, 235-251.
- 2145 Birks, H. J. B., Birks, H. H. 2016. How have studies of ancient DNA from sediments contributed to the
- reconstruction of Quaternary floras? New Phytol. 209, 499-506. http://dx.doi.org/10.1111/nph.13657.
- Birks, H. J. B., Lotter, A. F., Juggins, S., Smol, J. P. (Eds.), 2012. Tracking environmental change using lake
- sediments: data handling and numerical techniques, Vol. 5. Springer Netherlands.
- 2149 Bissett, A., Gibson, J. A. E., Jarman, S. N., Swadling, K. M., Cromer, L., 2005. Isolation, amplification, and
- 2150 identification of ancient copepod DNA from lake sediments. Limnol. Oceanogr. Methods 3, 533-542.
- 2151 Blaauw, M., 2010. Methods and code for 'classical' age-modelling of radiocarbon sequences. Quat. Geochronol. 5,
- 2152 512-518. http://dx.doi.org/10.1016/j.quageo.2010.01.002.
- 2153 Blaauw, M., Christen, J. A., 2011. Flexible paleoclimate age-depth models using an autoregressive gamma process.
- 2154 Bayesian Anal. 6, 457-474. http://dx.doi.org/10.1214/ba/1339616472.
- 2155 Blaauw, M., Heegaard, E., 2012. Estimation of age-depth relationships. In: Birks, H. J. B., Juggins, S., Lotter, A.,
- Smol, J. P. (Eds.), Tracking environmental change using lake sediments. Springer, Dordrecht, pp. 379-413.
- 2157 http://dx.doi.org/10.1007/978-94-007-2745-8\_12.
- Bloemsma, M. R., Zabel, M., Stuut, J. B. W., Tjallingii, R., Collins, J. A., Weltje, G. J., 2012. Modelling the joint
- variability of grain size and chemical composition in sediments. Sedimentary Geology 280, 135-148.
- 2160 Blomberg, S. P., Garland, T., Ives, A. R., 2003. Testing for Phylogenetic Signal in Comparative Data: Behavioral
- Traits Are More Labile. Evolution 57, 717-745. http://dx.doi.org/10.1111/j.0014-3820.2003.tb00285.x.
- 2162 Boessenkool, S., McGlynn, G., Epp, L. S., Taylor, D., Pimentel, M., Gizaw, A., Nemomissa, S., Brochmann, C.,
- Popp, M., 2014. Use of ancient sedimentary DNA as a novel conservation tool for high-altitude tropical
- 2164 biodiversity. Conserv. Biol. 28, 446-455. http://dx.doi.org/10.1111/cobi.12195.
- Bond, G., Heinrich, H., Broecker, W., Labeyrie, L., McManus, J., Andrews, J., Huon, S., Jantschik, R., Clasen, S.,

- Simet, C., Tedesco, K., Klas, M., Bonani, G., Ivy, S., 1992. Evidence for massive discharges of icebergs into the
- North Atlantic Ocean during the last glacial period. Nature 360, 245-249.
- 2168 Bond, G. C., Lotti, R., 1995. Iceberg discharges into the North Atlantic on millennial time scales during the last
- 2169 glaciation. Science 267, 1005-1010.
- Bowen, D. Q., Hughes, S. A., Sykes, G. A., Miller, G. H., 1989. Land-sea correlations in the Pleistocene based on
- isoleucine epimerisation in non-marine molluscs. Nature 340, 49-51.
- 2172 Bowen G. J., Wilkinson, B., 2002. Spatial distribution of  $\delta^{18}$ O in meteoric precipitation. Geology 30, 315-318.
- 2173 Bradbury, P. J., 1999. Continental diatoms as indicators of long-term environmental change. In: Stoermer, E. F.,
- 2174 Smoll, J. P. (Eds.), The Diatoms: Applications for the Environmental and Earth Sciences. Cambridge University
- 2175 Press, Cambridge, pp. 169-182.
- 2176 Bradley, R. S., 2014. Paleoclimatology: Reconstructing Climate of the Quaternary. Elsevier Academic Press, San
- 2177 Diego.
- 2178 Brocks, J. J., Grosjean, E., Logan, G. A., 2008. Assessing biomarker syngeneity using branched alkanes with
- quaternary carbon (BAQCs) and other plastic contaminants. Geochim. Cosmochim. Acta 72, 871-888.
- Broecker, W. S., 1994. Massive iceberg discharges as triggers for global climate change. Nature 372, 421-424.
- Brooks, A. S., Hare, P. E., Kokis, J. E., Miller, G. H., Ernst, R. D., Wendorf, F., 1990. Dating Pleistocene
- archaeological sites by protein diagenesis in ostrich eggshell. Science 248, 60-64.
- 2183 Brooks, J. L., 1950. Speciation in ancient lakes. Quat. Rev. Biol. 25, 30-60, 131-176.
- Brooks, J., Shaw, G., 1978. Sporopollenin: A review of its chemistry, palaeochemistry and geochemistry. Grana 17,
- **2185** 91-97.
- Brooks, P. W., Eglinton, G., Gaskell, S. J., McHugh, D. J., Maxwell, J. R., Philp, R. P., 1976. Lipids of recent
- sediments. Part 1: straight chain hydrocarbons and carboxylic acids of some temperate lacustrine and
- subtropical lagoonal/tidal fiat sediments. Chem. Geol. 18, 21-38.
- Brown, K. J., Rüber, L., Bills, R., Day, J. J., 2010. Mastacemblid eels support Lake Tanganyika as an evolutionary
- 2190 hotspot of diversification. BMC Evol. Biol. 10, 188. http://dx.doi.org/10.1186/1471-2148-10-188.
- Buckles, L. K., Weijers, J. W. H., Verschuren, D., Sinninghe Damsté, J. S., 2014. Sources of core and intact
- branched tetraether membrane lipids in the lacustrine environment: Anatomy of Lake Challa and its catchment,
- equatorial East Africa. Geochim. Cosmochim. Acta 140, 106-126.
- Buckley, M., Wadsworth, C., 2014. Proteome degradation in ancient bone: Diagenesis and phylogenetic potential.
- Palaeogeogr. Palaeoclimatol. Palaeoecol. 416, 69-79.

- Buckley, M., Walker, A., Ho, S. Y., Yang, Y., Smith, C., Ashton, P., Thomas-Oates, J., Cappellini, E., Koon, H.,
- Penkman, K., Elsworth, B., Ashford, D., Solazzo, C., Andrews, P., Strahler, J., Shapiro, B., Ostrom, P., Gandhi,
- 2198 H., Miller, W., Raney, B., Zylber, M. I., Gilbert, M. T., Prigodich, R. V., Ryan, M., Rijsdijk, K. F., Janoo, A.,
- 2199 Collins, M. J., 2008. Comment on "Protein Sequences from Mastodon and Tyrannosaurus rex Revealed by
- Mass Spectrometry". Science 319, 33c-33c.
- Bundy, J. G., Davey, M. P., Viant, M. R., 2009. Environmental metabolomics: a critical review and future
- perspectives. Metabolomics 5, 3-21.
- Bush, A. W., Powell, M. G., Arnold, W. S., Bert, T. M., Daley, G. M., 2002. Time-averaging, evolution, and
- morphologic variation. Paleobiology 28, 9-25.
- 2205 Camel, V., 2000. Microwave-assisted solvent extraction of environmental samples. Trends Anal. Chem. 19, 229-
- **2206** 248.
- 2207 Cantalapiedra, J. L., FitzJohn, R. G., Kuhn, T. S., Fernández, M. H., DeMiguel, D., Azanza, B., Morales, J.,
- Mooers, A. Ø., 2014. Dietary innovations spurred the diversification of ruminants during the Caenozoic. Proc.
- 2209 R. Soc. Lond. B 281, 20132746. http://dx.doi.org/10.1098/rspb.2013.2746.
- 2210 Cappellini, E., Jensen, L. J., Szklarczyk, D., Ginolhac, A., Da Fonseca, R. A. R., Stafford, T., Holen, S. R., Collins,
- 2211 M. J., Orlando, L. Willersley, E., Gilbert, M. T. P., Olsen, J. V., 2011. Proteomic analysis of a Pleistocene
- mammoth femur reveals more than one hundred ancient bone proteins. J. Proteome Res. 11, 917-926.
- 2213 Castañeda, I. S., Schouten, S., 2011. A review of molecular organic proxies for examining modern and ancient
- lacustrine environments. Quat. Sci. Rev. 30, 2851-2891.
- 2215 Cavalli-Sforza, L. L., Edwards, A. W. F., 2005 Reconstruction of evolutionary trees. In: Heywood V. H., McNeill
- 2216 J. (Eds.) Phenetic and Phylogenetic Classification. London: Systematics Association Publications No. 6,
- 2217 London, pp. 67-76.
- 2218 Clark, I., Fritz, I., 1997. Environmental Isotopes in Hydrogeology. Lewis, Boca Raton.
- 2219 Clavel, J., Escarguel, G., Merceron, G., 2015. mvMORPH: an R package for fitting multivariate evolutionary
- 2220 models to morphometric data. Methods Ecol. Evol. 6, 1311-1319. http://dx.doi.org/10.1111/2041-210X.12420.
- 2221 Coates, G. R., Xiao, L., Prammer, M. G., 1999. NMR Logging: Principles and Applications. Haliburton Energy
- 2222 Services, Houston.
- 2223 Cocquyt, C., 1998. Diatoms from the Northern Basin of Lake Tanganyika. Biblioth. Diatomol. 39, 1-276.
- 2224 Cohen, A. S., 2003. Paleolimnology: the history and evolution of lake systems. Oxford University Press, New
- 2225 York.

- 2226 Cohen, A. S., 2012. Scientific drilling and biological evolution in ancient lakes: lessons learned and
- 2227 recommendations for the future. Hydrobiologia 682, 3-25. http://dx.doi.org/10.1007/s10750-010-0546-7.
- 2228 Cohen, A. S., Stone, J. R., Beuning, K. R. M., Park, L. E., Reinthal, P. N., Dettman, D., Scholz, C. A., Johnson, T.
- 2229 C., King, J. W., Talbot, M. R., Brown, E. T., Ivory, S. J., 2007. Ecological consequences of early Late
- Pleistocene megadroughts in tropial Africa. Proc. Natl. Acad. Sci. USA 104, 16422-16427.
- 2231 http://dx.doi.org/10.1073/pnas.0703873104.
- Collins, M., Demarchi, B., 2014. Amino Acid Racemization, Paleoclimate. In: Rink, W. J., Thompson, J. (Eds.),
- Encyclopedia of scientific dating methods. Springer Netherlands, pp. 1-3.
- 2234 Condamine, F. L., Rolland, J., Morlon, H., 2013. Macroevolutionary perspectives to environmental change. Ecol.
- 2235 Lett. 16, 72-85. http://dx.doi.org/10.1111/ele.12062.
- 2236 Costa, K. M., Russell, J. M., Vogel, H., Bijaksana, S., 2015. Hydrological connectivity and mixing of Lake Towuti,
- Indonesia in response to paleoclimatic changes over the last 60,000 years. Palaeogeogr. Palaeoclimatol.
- 2238 Palaeoecol. 417, 467-475.
- 2239 Coyne, J. A., Orr, H. A., 2004. Speciation. Sinauer, Sunderland, Mass., USA.
- 2240 Cranwell, P. A., 1973. Chain-length distribution of *n*-alkanes from lake sediments in relation to post-glacial
- environmental change. Freshwat. Biol. 3, 259-265.
- 2242 Craig, H., 1961. Isotopic variations in meteoric waters. Science 133, 1833-1834.
- 2243 Craig, H., 1965. The measurement of oxygen isotope palaeotemperatures. In: Tongiorgi, E. (Ed.), Stable Isotopes in
- 2244 Oceanographic Studies and Palaeotemperatures. Pisa, Consiglio Nazionale delle Ricerche Laboratorio di
- Geologia Nucleare, pp. 161-182.
- 2246 Cunningham, L., Vogel, H., Nowaczyk, N., Wennrich, V., Juschus, O., Persson, P., Rosén, P., 2013. Climatic
- variability during the last interglacial inferred from geochemical proxies in the Lake El'gygytgyn sediment
- record. Palaeogeogr. Palaeoclimatol. Palaeoecol. 385, 408-414.
- 2249 Cvetkoska, A., Jovanovska, E., Francke, A., Tofilovska, S., Vogel, H., Levkov, Z., Donders, T., Wagner, B.,
- 2250 Wagner-Cremer, F., 2015b. Ecosystem regimes and responses in a coupled ancient lake system from MIS 5b to
- present: The diatom record of lakes Ohrid and Prespa. Biogeosci. Discuss. 12, 15051-15086.
- 2252 Cvetkoska, A., Reed, J. M., Levkov, Z., 2012. Diatoms as indicators of environmental change in ancient Lake
- Ohrid during the last glacial–interglacial cycle (ca 140 ka). In: Witkowski, A. (Ed.), Diatom Monographs, vol.
- 2254 15, ARG Gartner Verlag, Ruggell, Liechtenstein, 220 pp.
- Daniels, S. R., Phiri, E. E., Klaus, S., Albrecht, C., Cumberlidge, N., 2015. Multi-locus phylogeny of the

- 2256 Afrotropical freshwater crab fauna reveals historical drainage connectivity and transoceanic dispersal since the
- 2257 Eocene. Syst. Biol. 64, 549-567.
- 2258 Danley, P. D., Husemann, M., Ding, B., DiPietro, L. M., Beverly, E. J., Peppe, D. J., 2012. The impact of the
- geologic history and paleoclimate on the diversification of East African cichlids. Int. J. Evol. Biol. 2012, 1-20.
- 2260 http://dx.doi.org/10.1155/2012/574851.
- Dansgaard, W., 1964. Stable isotopes in precipitation. Tellus 16, 436-468.
- Dansgaard, W., Jonhsen, S. J., Clausen, H. B., Dahl-Jensen, D., Gundestrup, N. S., Hammer, C. U., Hvidberg, C.
- S., Steffensen, J. P., Sveinbjornsdottir, A. E., Jouzel, J., Bond, G., 1993. Evidence for general instability of past
- climate from a 250-kyr ice-core record. Nature 364, 218-220.
- Davis, M. P., Midford, P. E., Maddison, W., 2013. Exploring power and parameter estimation of the BiSSE method
- for analyzing species diversification. BMC Evol. Biol. 13, 38. http://dx.doi.org/10.1186/1471-2148-13-38.
- 2267 Day, J. J., Cotton, J. A., Barraclough, T. G., 2008. Tempo and mode of diversification of Lake Tanganyika cichlid
- 2268 fishes. PLoS ONE 3, e1730. http://dx.doi.org/10.1371/journal.pone.0001730.
- Dean, J. R., Jones, M. D., Leng, M. J., Noble, S. R., Metcalfe, S. E., Sloane, H. J., Sahy, D., Eastwood, W. J.,
- 2270 Roberts, C. N., 2015. Eastern Mediterranean hydroclimate over the late glacial and Holocene, reconstructed
- from the sediments of Nar lake, central Turkey, using stable isotopes and carbonate mineralogy. Quat. Sci. Rev.
- **2272** 124, 162-174.
- 2273 De Decker, P., Last, W. M., 1988. Modern dolomite deposition in continental, saline lakes, western Victoria,
- 2274 Australia. Geology 16, 29-32.
- De Jonge, C., Hopmans, E. C., Zell, C. I., Kim, J.-H., Schouten, S., Sinninghe Damsté, J. S., 2014. Occurrence and
- abundance of 6-methyl branched glycerol dialkyl glycerol tetraethers in soils: Implications for palaeoclimate
- reconstruction. Geochim. Cosmochim. Acta 141, 97-112.
- 2278 Denis, E. H., Toney, J. L., Tarozo, R., Scott Anderson, R., Roach, L. D., Huang, Y., 2012. Polycyclic aromatic
- 2279 hydrocarbons (PAHs) in lake sediments record historic fire events: Validation using HPLC-fluorescence
- detection. Org. Geochem. 45, 7-17.
- 2281 D'Hondt, S., Rutherford, S., Spivack, A. J., 2002. Metabolic activity of subsurface life in deep-sea sediments.
- 2282 Science 295, 2067-2070.
- 2283 Dieleman, J., Van Bocxlaer, B., Manntschke, C., Nyingi, D. W., Adriaens, D., Verschuren, D., 2015. Tracing
- 2284 functional adaptation in African cichlid fishes through morphometric analysis of fossil teeth: exploring the
- methods. Hydrobiologia 755, 73-88.

- Douglas, P. M. J., Pagani, M., Eglinton, T. I., Brenner, M., Hodell, D. A., Curtis, J. H., Ma, K. F., Breckenridge, A.,
- 2287 2014. Pre-aged plant waxes in tropical lake sediments and their influence on the chronology of molecular
- paleoclimate proxy records. Geochim. Cosmochim. Acta 141, 346-364.
- 2289 Dumont, H. J., 1998. The Caspian lake: History, biota, structure, and function. Limnol. Oceanogr. 43, 44-52.
- 2290 Dunn, K. J., Bergman, D. J., LaTorraca, G. A., 2002. Nuclear Magnetic Resonance Petrophysical and Logging
- Applications. Pergamon, Amsterdam.
- Dynesius, M., Jansson, R., 2014. Persistence of within-species lineages: a neglected control of speciation rates.
- 2293 Evolution 68, 923-934. http://dx.doi.org/10.1111/evo.12316.
- Eastman, J. M., Alfaro, M. E., Joyce, P., Hipp, A. L., Harmon, L. J., 2011. A Novel Comparative Method for
- 2295 Identifying Shifts in the Rate of Character Evolution on Trees. Evolution 65, 3578-3589.
- 2296 http://dx.doi.org/10.1111/j.1558-5646.2011.01401.x.
- Edwards, A. W. F., Cavalli-Sforza, L. L., 1964. Reconstruction of evolutionary trees. In: Heywood, V. H., McNeill,
- J. (Eds.), Phenetic and phylogenetic classification. Systematics Association pub. no. 6, London, pp. 67–76.
- Eicher, U., Siegenthaler, U., 1976. Palynalogical and oxygen isotope investigations on late-Glacial sediment cores
- 2300 from Swiss lakes. Boreas 5, 109-117.
- 2301 Ellis, D. V., Singer, J. M., 2007. Well Logging for Earth Scientists, 2<sup>nd</sup> ed. Springer, Amsterdam.
- 2302 Faegri, K., Kaland, P. E., Krzywinski, K., 1989. Textbook of pollen Analysis. Wiley, New York.
- 2303 Fazalova, V., Nevado, B., Peretolchina, T., Petunina, J., Sherbakov, D., 2010. When environmental changes do not
- cause geographic separation of fauna: differential responses of Baikalian invertebrates. BMC Evol. Biol. 10,
- **2305** 320.
- 2306 Filippov, A., Riedel, F., 2009. The late Holocene mollusc fauna of the Aral Sea and its biogeographical and
- ecological interpretation. Limnologica 39, 67-85.
- 2308 Föller, K., Stelbrink, B., Hauffe, T., Albrecht, C., Wilke, T., 2015. Constant diversification rates of endemic
- gastropods in ancient Lake Ohrid: ecosystem resilience likely buffers environmental fluctuations. Biogeosci. 12,
- 2310 7209-7222. http://dx.doi.org/10.5194/bg-12-7209-2015.
- Foote, M., 2000. Origination and extinction components of taxonomic diversity: general problems. Paleobiology
- 2312 26(sp4), 74-102. http://dx.doi.org/10.1666/0094-8373(2000)26[74:OAECOT]2.0.CO:2.
- 2313 Fourtanier, E., Kociolek, J. P., 2011. Catalogue of Diatom Names, California Academy of Sciences.
- http://research.calacademy.org/research/diatoms/names/index.asp.
- Francke, A., Wagner, B., Just, J., Leicher, N., Gromig, R., Baumgarten, H., Vogel, H., Lacey, J. H., Sadori, L.,

- Wonik, T., Leng, M. J., Zanchetta, G., Sulpizio, R., Giaccio, B., 2016. Sedimentological processes and
- environmental variability at Lake Ohrid (Macedonia, Albania) between 640 ka and present day. Biogeosci. (in
- 2318 press).
- Frank, U., Nowaczyk, N. R., Negendank, J. F. W., Melles, M., 2002. A paleomagnetic record from Lake Lama,
- northern Central Siberia, Phys. Earth Plant. In. 133, 3-20.
- Freckleton, R. P., 2012. Fast likelihood calculations for comparative analyses. Methods Ecol. Evol. 3, 940-947.
- 2322 http://dx.doi.org/10.1111/j.2041-210X.2012.00220.x.
- Friedman, M., Keck, B. P., Dornburg, A., Eytan R. I., Martin, C. H., Hulsey, C. D., Wainwright, P. C., Near, T. J.,
- 2324 2013. Molecular and fossil evidence place the origin of cichlid fishes long after Gondwanan rifting. Proc. R.
- 2325 Soc. Lond. B 280, 20131733. http://dx.doi.org/10.1098/rspb.2013.1733.
- Fritz, S. C., Cumming, B. F., Gasse, F., Laird, K. R., 1999. Numerical methods for the analysis of diatom
- assemblage data. In: Stoermer, E. F., Smol, J. P. (Eds.), The Diatoms: Applications for the Environmental and
- Earth Sciences. Cambridge University Press, Cambridge, pp. 41-72.
- García, N., López-Elías, J. A., Miranda, A., Martínez-Porchas, M., Huerta, N., García, A., 2012. Effect of salinity
- on growth and chemical composition of the diatom Thalassiosira weissflogii at three culture phases. Lat. Am. J.
- 2331 Aquat. Res. 40, 435-440.
- Gavryushkina, A., Heath, T. A., Ksepka, D. T., Stadler, T., Welch, D., Drummond, A. J., 2015. Bayesian total
- evidence dating reveals the recent crown radiation of penguins. ArXiv150604797 Q-Bio.
- Genner, M. J., Knight, M. E., Haesler, M. P., Turner, G. F., 2010. Establishment and expansion of Lake Malawi
- rock fish populations after a dramatic Late Pleistocene lake level rise. Mol. Ecol. 19, 170-182.
- Genner, M. J., Nichols, P., Carvalho, G. R., Robinson, R. L., Shaw, P. W., Smith, A., Turner, G. F., 2007.
- Evolution of a cichlid fish in a Lake Malawi satellite lake. Proc. Biol. Sci. 274, 2249-2257.
- 2338 Ghinassi, M., D'oriano, F., Benvenuti, M., Fedi, M., Awramik, S., 2015. Lacustrine facies in response to
- millennial-century-scale climate changes (Lake Hayk, northern Ethiopia). J. Sediment. Res. 85, 381-398.
- Glombitza, C., Stockhecke, M., Schubert, C. J., Vetter, A., Kallmeyer, J., 2013. Sulfate reduction controlled by
- organic matter availability in deep sediment cores from the saline, alkaline Lake Van (Eastern Anatolia,
- Turkey). Front. Microbiol. 4, 209.
- Gonzalez-Voyer, A., Kolm, N., 2011. Rates of phenotypic evolution of ecological characters and sexual traits
- during the Tanganyikan cichlid adaptive radiation. J. Evol. Biol. 24, 2378-2388.
- 2345 http://dx.doi.org/10.1111/j.1420-9101.2011.02365.x.

- 2346 Goodwin, D. H., Schöne, B. R., Dettman, D. L., 2003. Resolution and fidelity of oxygen isotopes as
- paleotemperature proxies in bivalve mollusk shells: models and observations. Palaios 18, 110-125.
- 2348 Gorthner, A., 1994. What is an ancient lake? In: Martens, K., Goddeeris, B., Coulter, G. (Eds.), Speciation in
- Ancient Lakes. Arch. Hydrobiol. 44, 97-100.
- 2350 Gross, M., 2012. The mysteries of the diatoms. Curr. Biol. 22, R581-R585.
- 2351 http://dx.doi.org/10.1016/j.cub.2012.07.041.
- Guru, D. S., Siddesha, S., Manjunath, S. (Eds.), 2013. Texture in Classification of Pollen Grain Images. Multimedia
- 2353 Processing, Communication and Computing Applications, Lecture Notes in Electrical Engineering, Vol. 213.
- Springer India, pp. 77-89.
- Hagelberg, E., Hofreiter, M., Keyser, C., 2015. Ancient DNA: the first three decades. Philos. Trans. R. Soc. Lond.
- 2356 B 370, 20130371.
- Hammarlund, D., Buchardt, B., 1996. Composite stable isotope records from a Late Weichselian lacustrine
- sequence at Graenge, Lolland, Denmark: Evidence of Allerod and Younger Dryas environments. Boreas 25, 8-
- **2359** 22.
- Hanisch, S., Ariztegui, D., Püttmann, W., 2003. The biomarker record of Lake Albano, central Italy implications
- for Holocene aquatic system response to environmental change. Org. Geochem. 34, 1223-1235.
- Hansen, T. F., 1997. Stabilizing selection and the comparative analysis of adaptation. Evolution 51, 1341-1351.
- Hansen, T. F., 2014. Use and misuse of comparative methods in the study of adaptation. In: Garamszegi, L. Z.
- 2364 (Ed.), Modern phylogenetic comparative methods and their application in evolutionary biology. Springer
- 2365 Heidelberg, pp. 351-379.
- 2366 Hare, P. E., Abelson, P. H., 1968. Racemization of amino acids in fossil shells. Yearbook of the Carnegie
- Institution of Washington 66, 526-528.
- Harmon, L. J., Harrison, S., 2015. Species diversity is dynamic and unbounded at local and continental scales. Am.
- 2369 Nat. 185, 584-593. http://dx.doi.org/10.1086/680859.
- Harmon, L. J., Losos, J. B., Jonathan Davies, T., Gillespie, R. G., Gittleman, J. L., Bryan Jennings, W., Kozak, K.
- 2371 H., McPeek, M. A., Moreno-Roark, F., Near, T. J., Purvis, A., Ricklefs, R. E., Schluter, D., Schulte II, J. A.,
- Seehausen, O., Sidlauskas, B. L., Torres-Carvajal, O., Weir, J. T., Mooers, A. Ø., 2010. Early bursts of body
- size and shape evolution are rare in comparative data. Evolution 64, 2385-2396.
- 2374 http://dx.doi.org/10.1111/j.1558-5646.2010.01025.x
- Harmon, L. J., Schulte, J. A., Larson, A., Losos, J. B., 2003. Tempo and Mode of Evolutionary Radiation in

- 2376 Iguanian Lizards. Science 301, 961-964. http://dx.doi.org/10.1126/science.1084786.
- Harvey, P. H., May, R. M., Nee, S., 1994. Phylogenies without fossils. Evolution 48, 523.
- Harzhauser, M., Mandic, O., Kern, A. K., Piller, W. E., Neubauer, T. A., Albrecht, C., Wilke, T., 2013. Explosive
- demographic expansion by dreissenid bivalves as a possible result of astronomical forcing. Biogeosciences 10,
- 2380 8423-8431. http://dx.doi.org/10.5194/bg-10-8423-2013.
- Hauffe, T., Albrecht, C., Wilke, T., 2015. Gastropod diversification and community structuring processes in ancient
- Lake Ohrid: a metacommunity speciation perspective. Biogeosci. Discuss. 12, 16081-16103.
- 2383 http://dx.doi.org/10.5194/bgd-12-16081-2015.
- Heath, T. A., Huelsenbeck, J. P., Stadler, T., 2014. The fossilized birth-death process for coherent calibration of
- divergence-time estimates. Proc. Natl. Acad. Sci. USA 111, E2957-E2966.
- 2386 http://dx.doi.org/10.1073/pnas.1319091111.
- Hendy, E. J., Tomiak, P. J., Collins, M. J., Hellstrom, J., Tudhope, A. W., Lough, J. M., Penkman, K. E. H., 2012.
- Assessing amino acid racemization variability in coral intra-crystalline protein for geochronological
- applications. Geochim. Cosmochim. Acta 86, 338-353.
- Herder, F., Pfaender, J., Schliewen, U. K., 2008. Adaptive sympatric speciation of polychromatic "roundfin" sailfin
- silverside fish in Lake Matano (Sulawesi). Evolution 62, 2178-2195.
- Hipsley, C. A., Müller, J., 2014. Beyond fossil calibrations: realities of molecular clock practices in evolutionary
- 2393 biology. Front. Genet. 5, 138. http://dx.doi.org/10.3389/fgene.2014.00138.
- 2394 Ho, S. Y., 2014. The changing face of the molecular evolutionary clock. Trends Ecol. Evol. 29, 496-503.
- 2395 http://dx.doi.org/10.1016/j.tree.2014.07.004.
- Ho, S. Y., Duchêne, S., 2014. Molecular-clock methods for estimating evolutionary rates and timescales. Mol. Ecol.
- 23, 5947-5965. http://dx.doi.org/10.1111/mec.12953.
- Ho, S. Y., Shapiro, B., 2011. Skyline-plot methods for estimating demographic history from nucleotide sequences.
- 2399 Mol. Ecol. Resour. 11, 423-434.
- 2400 Ho, S. Y., Tong, K. J., Foster, C. S., Ritchie, A. M., Lo, N., Crisp, M. D., 2015. Biogeographic calibrations for the
- 2401 molecular clock. Biol. Lett. 11, 20150194.
- 2402 Hofreiter, M., Serre, D., Poinar, H. N., Kuch, M., Pääbo, S., 2001. Ancient DNA. Nat. Rev. Genet. 2, 353-359.
- 2403 Holt, K. A., Bennett, K. D., 2014. Principles and methods for automated palynology. New Phytol. 203, 735-742.
- 2404 Holtvoeth, J., Rushworth, D., Imeri, A., Cara, M., Vogel, H., Wagner, T., Wolff, G. A., 2016. Improved end-
- 2405 member characterization of modern organic matter pools in the Ohrid Basin (Albania, Macedonia) and

- evaluation of new palaeoenvironmental proxies. Biogeosci., 13, 795-816. http://doi.org/10.5194/bg-13-795-
- 2407 2016
- Hooghiemstra, H., 1989. Quaternary and upper-Pliocene glaciations and forest development in the tropical Andes:
- evidence from a long high-resolution pollen record from the sedimentary basin of Bogata, Columbia.
- Palaeogeogr. Palaeoclimatol. Palaeoecol. 72, 11-26.
- Houle, D., Mezey, J., Galpern, P., Carter, A., 2003. Automated measurement of *Drosophila* wings. BMC Evol.
- 2412 Biol. 3:25. http://doi.org/10.1186/1471-2148-3-25
- Huang, S., Roy, K., Jablonski, D., 2015. Origins, bottlenecks, and present-day diversity: Patterns of morphospace
- occupation in marine bivalves. Evolution 69, 735-746. http://doi.org/10.1111/evo.12608
- 2415 Huang, Y. S., Shuman, B., Wang, Y., Webb, T., 2002. Hydrogen isotope ratios of palmitic acid in lacustrine
- sediments record late quaternary climate variations. Geology 30, 1103-1106.
- 2417 Huang, Y. S., Shuman, B., Wang, Y., Webb, T., 2004. Hydrogen isotope ratios of individual lipids in lake
- sediments as novel tracers of climatic and environmental change: a surface sediment test. J. Paleolimn. 31, 363-
- **2419** 375.
- 2420 Hubert, N., Calcagno, V., Etienne, R. S., Mouquet, N., 2015. Metacommunity speciation models and their
- implications for diversification theory. Ecol. Lett. 18, 864-881. http://doi.org/10.1111/ele.12458.
- Hunt, G., 2006. Fitting and comparing models of phyletic evolution: Random walks and beyond. Paleobiology 32,
- 2423 578-601.
- 2424 Hunt, G., 2012. paleoTS: Modeling evolution in paleontological time-series, version 0.4-4. Available at
- http://cran.r-project.org/web/packages/paleoTS/index.html. Accessed August, 2015.
- Hunt, G., Bell, M. A., Travis, M. P., 2008. Evolution toward a new adaptive optimum: phenotypic evolution in a
- fossil stickleback lineage. Evolution 62, 700-710.
- 2428 Inagaki, F., 2010. Deep subseafloor microbial communities. In: Encyclopedia of Life Sciences. John Wiley & Sons,
- 2429 Ltd., Chichester, UK.
- Insinga, D. D., Tamburrino, S., Lirer, F., Vezzoli, L., Barra, M., De Lange, G. J., Tiepolo, M., Vallefuoco, M.,
- 2431 Mazzola, S., Sprovieri, M., 2014. Tephrochronology of the astronomically-tuned KC01B deep-sea core, Ionian
- Sea: insights into the explosive activity of the Central Mediterranean area during the last 200 ka. Quat. Sci. Rev.
- 2433 85, 63-84. http://dx.doi.org/10.1016/j.quascirev.2013.11.019.
- 2434 Ishiwatari, R., Yamamoto, S., Shinoyama, S., 2006. Lignin and fatty acid records in Lake Baikal sediments over the
- last 130 kyr: A comparison with pollen records. Org. Geochem. 37, 1787-1802.

- 2436 Izart, A., Palhol, F., Gleixner, G., Elie, M., Blaise, T., Suarez-Ruiz, I., Sachsenhofer, R. F., Privalov, V. A., Panova,
- E. A., 2012. Palaeoclimate reconstruction from biomarker geochemistry and stable isotopes of *n*-alkanes from
- 2438 Carboniferous and Early Permian humic coals and limnic sediments in western and eastern Europe. Org.
- 2439 Geochem. 43, 125-149.
- 2440 Jalba, A. C., Wilkinson, M. H. F., Roerdink, J. B. T. M., Bayer, M. M., Juggins, S., 2005. Automatic diatom
- identification using contour analysis by morphological curvature scale spaces. Mach. Vision Appl. 16, 217-228.
- 2442 Jervey, M. T., 1988, Quantitative geological modeling of siliciclastic rock sequences and their seismic expression,
- In: Wilgus, C. K., Hastings, B. S., Kendall, C. G., Posamentier, H.W., Ross, C. A., Van Wagoner, J. C. (Eds.),
- Sea Level Changes an Integrated Approach, vol 42. SEPM Spec. Publ., pp. 47-69.
- 2445 Jørgensen, T., Haile, J., Möller, P., Andreev, A., Boessenkool, S., Rasmussen, M., Kienast, F., Coissac, E.,
- Taberlet, P., Brochmann, C., Bigelow, N. H., Andersen, K., Orlando, L., Gilbert, M. T., Willerslev, E., 2012. A
- 2447 comparative study of ancient sedimentary DNA, pollen and macrofossils from permafrost sediments of northern
- Siberia reveals long-term vegetational stability. Mol. Ecol. 21, 1989-2003.
- Jovanovska, E., Cvetkoska, A., Hauffe, T., Levkov, Z., Wagner, B., Sulpizio, R., Francke, A., Albrecht, C., Wilke,
- T., 2016. Differential resilience of ancient sister lakes Ohrid and Prespa to environmental disturbances during
- 2451 the Late Pleistocene. Biogeosci. 13, 1149-1161. http://dx.doi.org/10.5194/bg-13-1149-2016.
- Juggins, S., 2013. Quantitative reconstructions in palaeolimnology: new paradigm or sick science? Quat. Sci. Rev.
- 2453 64, 20-32. http://doi.org/10.1016/j.quascirev.2012.12.014
- Juggins, S., Birks, H. J. B., 2012. Quantitative environmental reconstructions from biological data. In: Birks, H. J.
- B., Lotter, A. F., Juggins, S., Smol, J. P. (Eds.), Tracking environmental change using lake sediments: data
- handling and numerical techniques, Vol. 5. Springer Netherlands, pp. 431-494.
- 2457 Kaandorp, R. J. G., Vonhof, H. B., Wesselingh, F. P., Pittman, L. R., Kroon, D., van Hinte, J. E., 2005. Seasonal
- Amazonian rainfall variation in the Miocene Climate Optimum. Palaeogeogr. Palaeoclimatol. Palaeoecol. 221,
- **2459** 1-6.
- 2460 Kallmeyer, J., Grewe, S., Glombitza, C., Axel Kitte, J., 2015. Microbial abundance in lacustrine sediments: a case
- study from Lake Van, Turkey. Int. J. Earth Sci. (Geol. Rundsch.) 104, 1667-1677.
- 2462 Kallmeyer, J., Pockalny, R., Adhikari, R. R., Smith, D. C., D'Hondt, S., 2012. Global distribution of microbial
- abundance and biomass in subseafloor sediment. Proc. Natl. Acad. Sci. USA 109, 16213-16216.
- Kashiwaya, K., Ochiai, S., Sakai, H., Kawai, T., 2001. Orbit-related long-term climate cycles revealed in a 12-Myr
- continental record from Lake Baikal. Nature 410, 71-74.

- Kaufman, D. S., 2003a. Dating deep-lake sediments by using amino acid racemization in fossil ostracodes. Geology
- **2467** 31, 1049-1052.
- Kaufman, D. S., 2003b. Amino acid palaeothermometry of Quaternary ostracodes from the Bonneville Basin, Utah.
- 2469 Quat. Sci. Rev. 22, 899-914.
- 2470 Kelts, K., Talbot, M. R., 1990. Lacustrine carbonates as geochemical archives of environmental change and biotic /
- abiotic interactions. In: Tilzer, M. M., Serruya, C. (Eds.), Ecological structure and function in large lakes.
- Springer, Heidelberg, pp. 288-315.
- 2473 Kenyon, W. E., 1997. Petrophysical Principles of Applications of NMR Logging. The Log Analyst 38, 21-43.
- 2474 Kermarrec, L., Bouchez, A., Rimet, R., Humbert, J.-F., 2013. First evidence of the existence of semi-cryptic species
- and of a phylogeographic structure in the *Gomphonema parvulum* (Kützing) Kützing complex. Protist 164, 686-
- 2476 705.
- 2477 Khursevisch, G., 2006. Evolution of the extinct genera belonged to the family Stephanodiscaceae (Bacillariophyta)
- during the last eight million years in Lake Baikal. In: Ognjanova-Rumenova, N., Manoylov K. (Eds.), Advances
- in phycological studies. Pensoft Publishers, Sofia, pp. 73-89.
- 2480 Khursevich, G., Prokopenko, A. A., 2009. Diatom record from Lake Hovsgol, Mongolia, during the last 1 Ma: The
- results from the HDP-04 drill core. Quatern. Int. 205, 84-97.
- Kim, S. T., O'Neil, J. R., 1997. Equilibrium and nonequilibrium oxygen isotope effects in synthetic carbonates.
- 2483 Geochim. Cosmochim. Acta 61, 3461-3475.
- 2484 King, B., Lee, M. S. Y., 2015. Ancestral State Reconstruction, Rate Heterogeneity, and the Evolution of Reptile
- 2485 Viviparity. Syst. Biol. 64, 532-544. http://dx.doi.org/10.1093/sysbio/syv005.
- 2486 Kloster, M., Kauer, G., Beszteri, B., 2014. SHERPA: an image segmentation and outline feature extraction tool for
- 2487 diatoms and other objects. BMC Bioinformatics 15, 218. http://dx.doi.org/10.1186/1471-2105-15-218.
- 2488 Koblmüller, S., Odhiambo, E. A., Sinyinza, D., Sturmbauer, C., Sefc, K. M., 2015. Big fish, little divergence:
- phylogeography of Lake Tanganyika's giant cichlid, *Boulengerochromis microlepis*. Hydrobiologia 748, 29-38.
- 2490 http://doi.org/10.1007/s10750-014-1863-z.
- 2491 Koblmüller, S., Salzburger, W., Sturmbauer, C., 2004. Evolutionary relationships in the sand-dwelling cichlid
- 2492 lineage of Lake Tanganyika suggest multiple colonization of rocky habitats and convergent origin of biparental
- 2493 mouthbrooding. J. Mol. Evol. 58, 79-96.
- Koblmüller, S., Salzburger, W., Obermüller, B., Eigner, E., Sturmbauer, C., Sefc, K. M., 2011. Separated by sand,
- 2495 fused by dropping water: habitat barriers and fluctuating water levels steer the evolution of rock-dwelling

- cichlid populations in Lake Tanganyika. Mol. Ecol. 20, 2272-2290.
- Kocher, T. D., 2004. Adaptive evolution and explosive speciation: the cichlid fish model. Nat. Rev. Genet. 5, 288-
- 2498 298. http://dx.doi.org/10.1038/nrg1316.
- 2499 Konhauser, K., 2007. Introduction to Geomicrobiology. Blackwell Science Ltd., Oxford.
- 2500 Kornilova, A., Rosell-Melé, O., 2003. Application of microwave-assisted extraction to the analysis of biomarker
- climate proxies in marine sediments. Org. Geochem. 34, 1517-1523.
- Koskinen, M. T., Knizhin, I., Primmer, C. R., Schlötterer, C., Weiss, S., 2002. Mitochondrial and nuclear DNA
- phylogeography of *Thymallus* spp. (grayling) provides evidence of ice-age mediated environmental
- perturbations in the world's oldest body of fresh water, Lake Baikal. Mol. Ecol. 11, 2599-2611.
- 2505 Krause, J., 2010. From Genes to Genomes: What is New in Ancient DNA? Mitteilungen der Gesell. für
- 2506 Urgeschichte 19, 11-33.
- Kroll, O., Hershler, R., Albrecht, C., Terrazas, E. M., Apaza, R., Fuentealba, C., Wolff, C., Wilke, T., 2012. The
- endemic gastropod fauna of Lake Titicaca: correlation between molecular evolution and hydrographic history.
- 2509 Ecol. Evol. 2, 1517-1530. http://dx.doi.org/10.1002/ece3.280.
- 2510 Kröpelin, S., Verschuren, D., Lézine, A.-M., Eggermont, H., Cocquyt, C., Francus, P., Cazet, J.-P., Fagot, M.,
- Rumes, B., Russell, J. M., Darius, F., Conley, D. J., Schuster, M., Von Suchodoletz, H., Engstrom, D. R., 2008.
- 2512 Climate-driven ecosystem succession in the Sahara: the past 6000 years. Science 320, 765-768.
- Kulikovskiy, M., Lange-Bertalot, H., Metzeltin, D., Witkowski, A., 2012. Lake Baikal: Hotspot of endemic
- diatoms, I. Iconogr. Diatomol. 23, 1-607.
- 2515 Kylander, M. E., Bindler, R., Martínez Cortizas, A., Gallagher, K., Mörth, C.-M., Rauch, S., 2013. A Novel
- 2516 Geochemical Approach to Paleorecords of Dust Deposition and Effective Humidity: 8500 Years of Peat
- Accumulation at Store Mosse ("Big Bog"), Sweden. Quat. Sci. Rev. 69, 69-82.
- Lacey, J. H., Francke, A., Leng, M. J., Vane, C. H., Wagner, B., 2015. A high-resolution Late Glacial to Holocene
- record of environmental change in the Mediterranean from Lake Ohrid (Macedonia/Albania). Int. J. Earth Sci.
- **2520** 104, 1623-1638.
- Lacey, J. H., Leng, M. J., Francke, A., Sloane, H. J., Milodowski, A., Vogel, H., Baumgarten, H., Zanchetta, G.,
- Wagner, B., 2016. Northern Mediterranean climate since the Middle Pleistocene: a 637 ka stable isotope record
- from Lake Ohrid (Albania/Macedonia). Biogeosciences 13, 1801-1820. http://dx.doi.org/10.5194/bg-13-1801-
- **2524** 2016.
- Laj, C., Channell, J. E. T., 2009. Geomagnetic excursions. In: Kono, M., Schubert, G. (Eds.), Geomagnetism.

- Elsevier, Amsterdam, pp. 373-416.
- Lamb, H., Kebede, S., Leng, M. J., Ricketts, D., Telford, R., Umer, M., 2002. Origin and stable isotope
- composition of aragonite laminae in an Ethiopian crater lake. In: Odada, E., Olago, D. (Eds.), The East African
- 2529 Great Lakes Region: Limnology, Palaeoclimatology and Biodiversity, Advances in Global Research Series,
- 2530 Kluwer publishers, Dordrecht.
- Langlet, D., Alleman, L. Y., Plisnier, P. D., Hughes, H., André, L., 2007. Manganese content records seasonal
- 2532 upwelling in Lake Tanganyika mussels. Biogeosciences 4, 195-203.
- Lawing, A. M., Matzke, N. J., 2014. Conservation paleobiology needs phylogenetic methods, Ecography 37, 1109-
- 2534 1122. http://dx.doi.org/10.1111/ecog.00783.
- Leicher, N., Zanchetta, G., Sulpizio, R., Giaccio, B., Wagner, B., Nomade, S., Francke, A., Del Carlo, P., 2015.
- First tephrostratigraphic results of the DEEP site record from Lake Ohrid, Macedonia, Biogeosci. Discuss. 12,
- 2537 15411-15460. http://dx.doi.org/10.5194/bgd-12-15411-2015.
- Leng, M. J., Barker, P. A., 2006. A review of the oxygen isotope composition of lacustrine diatom silica for
- palaeoclimate reconstruction. Earth-Sci. Rev. 75, 5-27.
- Leng, M. J., Henderson, A. C. G., 2013. Recent advances in isotopes as palaeolimnological proxies. J. Paleolimnol.
- **2541** 49, 481-496.
- Leng, M. J., Lewis, J. J., 2014. Oxygen isotopes in Molluscan shell: Applications in environmental archaeology.
- 2543 Environ. Archaeol. http://dx.doi.org/10.1179/1749631414Y.0000000048.
- Leng, M. J., Marshall, J. D., 2004. Palaeoclimate interpretation of stable isotope data from lake sediment archives.
- 2545 Quat. Sci. Rev. 23, 811-831.
- Leng, M. J., Roberts, N., Reed, J. M., Sloane, H. J., 1999b. Late Quaternary climatic and limnological variations
- based on carbon and oxygen isotope data from authigenic and ostracod carbonate in the Konya Basin, Turkey. J.
- 2548 Paleolimnol. 22, 187-204.
- Levkov, Z., Krstic, S., Metzeltin, D., Nakov, T., 2007. Diatoms of Lakes Prespa and Ohrid (Macedonia). Iconogr.
- 2550 Diatomol. 16, 1-603.
- 2551 Levkov, Z., Williams, D. M., 2012. Checklist of diatoms (Bacillariophyta) from Lake Ohrid and Lake Prespa
- 2552 (Macedonia), and their watersheds. Phytotaxa 45, 1-76.
- Liang, L., Xu, B., Chen, Y., Liu, Y., Cao, W., Fang, L., Feng, L., Goodchild, M. F., Gong, P., 2010. Combining
- 2554 spatial-temporal and phylogenetic analysis approaches for improved understanding on global H5N1
- 2555 transmission. PLoS ONE 5, e13575. http://dx.doi.org/10.1371/journal.pone.0013575.

- Lindhorst, K., Krastel, S., Reicherter, K., Stipp, M., Wagner, B., Schwenk, T., 2015. Sedimentary and tectonic
- evolution of Lake Ohrid (Macedonia/Albania). Basin Res. 27, 84-101. http://dx.doi.org/10.1111/bre.12063.
- 2558 Lisiecki, L. E., Raymo, M. E., 2005. A Pliocene-Pleistocene stack of 57 globally distributed benthic δ18O records.
- 2559 Paleoceanography 20, PA1003. http://dx.doi.org/10.1029/2004pa001071.
- Litt, T., Pickarski, N., Heumann, G., Stockhecke, M., Tzedakis, P. C., 2014. A 600,000 year long continental pollen
- record from Lake Van, eastern Anatolia (Turkey). Quat. Sci. Rev. 104, 30-41.
- Lovell, M., Parkinson, N. (Eds.), 2002. Geological Applications of Well Logs. AAPG Methods in Exploration
- Series No. 13. Tulsa.
- Lowe, J., Walker, M., 2015. Amino acid geochronology (Chapter 5, Section 5.6.1). In: Reconstructing Quaternary
- Environments, 3<sup>rd</sup> ed. Routledge, pp. 332-339.
- Luthi, S. M., 2001. Geological well logs, their use in reservoir modelling. Springer, Berlin.
- 2567 Lyons, R. P., Scholz, C. A., Cohen, A. S., King, J. W., Brown, E. T., Ivory, S. J., Johnson, T. C., Deino, A. L.,
- Reinthal, P. N., McGlue, M. M., Blome, M. W., 2015. Continuous 1.3-million-year record of East African
- 2569 hydroclimate, and implications for patterns of evolution and biodiversity. Proc. Natl. Acad. Sci. 112, 15568–
- 2570 15573. http://dx.doi.org/10.1073/pnas.1512864112
- Mackay, A. W., 2007. The paleoclimatology of Lake Baikal: a diatom synthesis and prospectus. Earth-Sci. Rev.
- **2572** 82,181-215.
- 2573 Mackay, A. W., Battarbee, R. W., Flower, R. J., Granin, N. G., Jewson, D. H., Ryves, D. B., Sturm, M., 2003.
- Assessing the potential for developing internal diatom-based inference models in Lake Baikal. Limnol.
- 2575 Oceanogr. 48, 1183-1192. http://dx.doi.org/10.4319/lo.2003.48.3.1183.
- Mackay, A. W., Edlund, M. B., Khursevich, G., 2010. Diatoms in ancient lakes. In: Smol, J. P., Stoermer, E. F.
- 2577 (Eds.), The Diatoms: Applications for the Environmental and Earth Sciences, 2<sup>nd</sup> ed. Cambridge University
- 2578 Press, Cambridge, pp. 209-228. http://dx.doi.org/10.1017/CBO9780511763175.012.
- Magee, J. W., Bowler, J. M., Miller, G. H., Williams, D., 1995. Stratigraphy, sedimentology, chronology and
- palaeohydrology of Quaternary lacustrine deposits at Madigan Gulf, Lake Eyre, South Australia. Palaeogeogr.
- Palaeoclimatol. Palaeoecol. 113, 3-42.
- 2582 Magyar, I., Müller, P. M., Sztanó, O., Babinszki, E., Lantos, M., 2006. Oxygen-related facies in Lake Pannon
- deposits (Upper Miocene) at Budapest-Köbánya. Facies, 52, 209-220.
- Mahler, D. L., Ingram, T., Revell, L. J., Losos, J. B., 2013. Exceptional Convergence on the Macroevolutionary
- Landscape in Island Lizard Radiations. Science 341, 292-295. http://dx.doi.org/10.1126/science.1232392.

- Mansilla, C., Novais, M. H., Faber, E., Martínez-Martínez, D., De Hosson, J. T., 2015. On the 3D reconstruction of
- diatom frustules: a novel method, applications, and limitations. J. Appl. Phycol. 27, 1-14.
- Marcos, J. V., Nava, R., Cristóbal, G., Redondo, R., Escalante-Ramírez, B., Bueno, G., Déniz, Ó., González-Porto
- A., Pardo, C., Chung, F., Rodríguez, T., 2015. Automated pollen identification using microscopic imaging and
- texture analysis. Micron 68, 36-46. http://dx.doi.org/10.1016/j.micron.2014.09.002.
- Mardis, E. R., 2011. A decade's perspective on DNA sequencing technology. Nature 470, 198-203.
- 2592 http://dx.doi.org/10.1038/nature09796.
- Martens, K., 1997. Speciation in ancient lakes. Trends Ecol. Evol. 12, 177-182.
- Marynowski, L., Rakociński, M., Borcuch, E., Kremer, B., Schubert, B. A., Jahren, A. H., 2011. Molecular and
- 2595 petrographic indicators of redox conditions and bacterial communities after the F/F mass extinction (Kowala,
- Holy Cross Mountains, Poland), Palaeogeogr. Palaeoclim. Palaeoecol. 306, 1-14.
- 2597 Mazzini, I., Gliozzi, E., Koci, R., Soulie-Märsche, I., Zanchetta, G., Baneschi, I., Sadori, L., Giardini, M., Van
- Welden, A., Bushati, S., 2015. Historical evolution and Middle to Late Holocene environmental changes in
- Lake Shkodra (Albania): New evidences from micropaleontological analysis. Palaeogeogr. Palaeoclim.
- 2600 Palaeoecol. 419, 47-59.
- 2601 McCoy, W. D., 1987. Quaternary aminostratigraphy of the Bonneville Basin, western United States. Bull. Geol.
- 2602 Soc. Am. 98, 99-112.
- 2603 McCrea, J. M., 1950. On the isotopic chemistry of carbonates and palaeo-temperature scale. J. Chem. Phys. 18,
- 2604 849-857.
- Meixner, M. J., Lüter, C., Eckert, C., Itskovich, V., Janussen, D., von Rintelen, T., Hess, W. R., 2007. Phylogenetic
- analysis of freshwater sponges provide evidence for endemism and radiation in ancient lakes. Mol. Phylogenet.
- 2607 Evol. 45, 875-886.
- 2608 Melles, M., Brigham-Grette, J., Glushkova, O. Y., Minyuk, P. S., Nowaczyk, N. R., Hubberten, H. W., 2007.
- Sedimentary geochemistry of core PG1351 from Lake El'gygytgyn a sensitive record of climate variability in
- the East Siberian Arctic during the past three glacialinterglacial cycles. J. Paleolimnol. 37, 89-104.
- Melles, M., Brigham-Grette, J., Minyuk, P. S., Nowaczyk, N. R., Wennrich, V., DeConto, R. M., Anderson, P. M.,
- Andreev, A. A., Coletti, A., Cook, T. L., Haltia-Hovi, E., Kukkonen, M., Lozhkin, A. V., Rosén, P., Tarasov, P.,
- Vogel, H., Wagner, B., 2012. 2.8 Million years of Arctic Climate Change from Lake El'gygytgyn, NE Russia.
- 2614 Science 337, 315-320.
- Merrill, R. T., McElhinny, M. W., McFadden, P. L., 2006. The magnetic field of the Earth paleomagnetism, the

- core, and the deep mantle (2nd ed). Elsevier, Burlington.
- 2617 Metzker, M. L., 2010. Sequencing technologies the next generation. Nat. Rev. Genet. 11, 31-46.
- 2618 http://dx.doi.org/10.1038/nrg2626.
- Meyer-Jacob, C., Vogel, H., Boxberg, F., Rosén, P., Weber, M. E., Bindler, R., 2014a. Independent measurement
- of biogenic silica in sediments by FTIR spectroscopy and PLS regression. J. Paleolimnol. 52, 245-255.
- Meyer-Jacob, C., Vogel, H., Gebhardt, C., Wennrich, V., Melles, M., Rosén, P., 2014b. Biogeochemical variability
- during the past 3.6 million years recorded by FTIR spectroscopy in the sediment record of Lake El'gygytgyn,
- Far East Russian Arctic. Clim. Past 10, 209-220.
- Meyers, P. A., 2003. Applications of organic geochemistry to paleolimnological reconstructions: a summary of
- examples from the Laurentian Great Lakes. Org. Geochem. 34, 261-289.
- Miller, G. H., Hare, P. E., 1980. Amino acid geochronology: integrity of the carbonate matrix and potential of
- molluscan fossils. In: Hare, P. E., Hoering, T. C., King Jr., K. (Eds.), Biogeochemistry of Amino Acids. Wiley,
- 2628 New York, pp. 415-443.
- Mischke, S., Rajabov, I., Mustaeva, N., Zhang, C., Herzschuh, U., Boomer, I., Brown, E. T., Andersen, N., Myrbo,
- A., Ito, E., Schudack, M. E., 2010. Modern hydrology and late Holocene history of Lake Karakul, eastern
- Pamirs (Tajikistan): a reconnaissance study. Palaeogeogr. Palaeoclim. Palaeoecol. 289, 10-24.
- 2632 Morlon, H., 2014. Phylogenetic approaches for studying diversification. Ecol. Lett. 17, 508-525.
- 2633 http://dx.doi.org/10.1111/ele.12251.
- Morlon, H., Parsons, T. L., Plotkin, J. B., 2011. Reconciling molecular phylogenies with the fossil record. Proc.
- 2635 Natl. Acad. Sci. USA 108, 16327-16332. http://dx.doi.org/10.1073/pnas.1102543108.
- Mosleh, M. A., Manssor, H., Malek, S., Milow, P., Salleh, A., 2012. A preliminary study on automated freshwater
- algae recognition and classification system. BMC Bioinformatics 13, 1-13.
- Mourguiart, P., Corrège, T., Wirrmann, D., Argollo, J., Montenegro, M.E., Pourchet, M., Carbonel, P., 1998.
- Holocene palaeohydrology of Lake Titicaca estimated from an ostracod-based transfer function. Palaeogeogr.
- 2640 Palaeoclimatol. Palaeoecol. 143, 51–72. http://dx.doi.org/10.1016/S0031-0182(98)00068-6.
- Müller, J., Oberhänsli, H., Melles, M., Schwab, M., Rachold, V., Hubberten, H.-W., 2001. Late Pliocene
- sedimentation in Lake Baikal: implications for climatic and tectonic change in SE Siberia. Palaeogeogr.
- 2643 Palaeoclimatol. Palaeoecol. 174, 305-326. http://dx.doi.org/10.1016/S0031-0182(01)00320-0.
- Munro, M. A. R., Kresier, A. M., Battarbee, R. W., Juggins, S., Stevenson, A. C., Anderson, D.S., Anderson, N. J.,
- Berge, F., Birks, H. J. B., Davis, R. B., Fritz, S. C., Haworth, E. Y., Jones, V. J., Kingston, J. C., Rengberg, I.,

- 2646 1990. Diatom quality control and data handling. Philos. Trans. R. Soc. Lond. B 327, 257-261.
- Muschick, M., Indermaur, A., Salzburger, W., 2012. Convergent evolution within an adaptive radiation of cichlid
- fishes. Curr. Biol. 22, 2362-2368. http://dx.doi.org/10.1016/j.cub.2012.10.048.
- Muschick, M., Nosil, P., Roesti, M., Dittmann, M. T., Harmon, L., Salzburger, W., 2014. Testing the stages model
- in the adaptive radiation of cichlid fishes in East African Lake Tanganyika. Proc. R. Soc. Lond. B 281,
- 2651 20140605. http://dx.doi.org/10.1098/rspb.2014.0605.
- Naeher, S., Gilli, A., North, R., Hamann, Y., Schubert, C., 2013. Tracing bottom water oxygenation with
- sedimentary Mn/Fe ratios in Lake Zurich, Switzerland. Chem. Geol. 352 125-133.
- Neubauer, T. A., Harzhauser, M., Georgopoulou, E., Kroh, A., Mandic, O., 2015. Tectonics, climate, and the rise
- and demise of continental aquatic species richness hotspots. Proc. Natl. Acad. Sci. USA 112, 11478-11483.
- 2656 http://dx.doi.org/10.1073/pnas.1503992112.
- Nevado, B., Mautner, S., Sturmbauer, C., Verheyen, E., 2013. Water-level fluctuations and metapopulation
- dynamics as drivers of genetic diversity in populations of three Tanganyikan cichlid fish species. Mol. Ecol. 22,
- **2659** 3933-3948.
- Ng, J., Smith, S. D., 2014. How traits shape trees: new approaches for detecting character state-dependent lineage
- diversification. J. Evol. Biol. 27, 2035-2045. http://dx.doi.org/10.1111/jeb.12460.
- Niemi, T. M., Ben-Avraham, Z., Gat, J. R., 1997. The Dead Sea, the lake and its Setting, Monographs on Geology
- and Geophysics No. 36. Oxford University Press, New York.
- Nowaczyk, N. R., Haltia-Hovi, E. M., Ulbricht, D., Wennrich, R., Sauerbrey, M. A., Rosén, P., Vogel, H., Francke,
- A., Meyer-Jacob, C., Andreev, A. A., Lozhkin, A., 2013. Chronolgy of Lake El'gygytgyn sediments a
- combined magnetostratigraphic, palaeoclimatic and orbital tuning study based on multi-parameter analyses.
- 2667 Clim. Past 9, 2413-2432. http://dx.doi.org/10.5194/cp-9-2413-2013.
- O'Meara, B. C., Ané, C., Sanderson, M. J., Wainwright, P. C., 2006. Testing for different rates of continuous trait
- 2669 evolution using likelihood. Evolution 60, 922-933. http://dx.doi.org/10.1111/j.0014-3820.2006.tb01171.x
- 2670 Okuda, N., Watanabe, K., Fukumori, K., Nakano, S. I., Nakazawa, T., 2014. Origin and diversification of
- freshwater fishes in Lake Biwa. In: Okuda, N., Watanabe, K., Fukumori, K., Nakano, S. I., Nakazawa, T. (Eds.),
- Biodiversity in aquatic systems and environments. Springer Japan, pp. 1-19.
- 2673 Ortiz, J. E., Torres, T., Delgado, A., Julià, R., Llamas, F. J., Soler, V., Delgado, J., 2004. Numerical dating
- 2674 algorithms of amino acid racemization ratios analyzed in continental ostracodes of the Iberian Peninsula
- 2675 (Spain). Application to Guadix-Baza Basin (southern Spain). Quat. Sci. Rev. 23, 717-730.

- O'Sullivan, P., 2004. Palaeolimnology. In: O'Sullivan, P. E., Reynolds, C. S. (Eds.), The Lakes Handbook. Volume
- 1: Limnology and Limnetic Ecology. Blackwell Publishing, Oxford, pp. 609-666.
- 2678 Ostrom, P. H., Schall, M, Gandhi, H., Shen, T.-L., Hauschka, P. V., Strahler, J. R., Gage, D. A., 2000. New
- 2679 strategies for characterizing ancient proteins using matrix-assisted laser desorption ionization mass
- spectrometry. Geochim. Cosmochim. Acta 64, 1043-1050.
- Oviatt, C. G., Thompson, R. S., Kaufman, D. S., Bright, J., Forester, R. M., 1999. Reinterpretation of the Burmester
- 2682 Core, Bonneville Basin, Utah. Quat. Res. 52, 180-184.
- Pääbo, S., Poinar, H., Serre, D., Jaenicke-Després, V., Hebler, J., Rohland, N., Kuch, M., Krause, J., Vigilant, L.,
- Hofreiter, M., 2004. Genetic Analyses from Ancient DNA. Annu. Rev. Genet. 38, 645-679.
- Pansu, J., Giguet-Covex, C., Ficetola, G. F., Gielly, L., Boyer, F., Zinger, L., Arnaud, F., Poulenard, J., Taberlet, P.,
- 2686 Choler, P., 2015. Reconstructing long-term human impacts on plant communities: an ecological approach based
- on lake sediment DNA. Mol. Ecol. 24, 1485-1498. http://dx.doi.org/10.1111/mec.13136.
- Parducci, L., Matetovici, I., Fontana, S. L., Bennett, K. D., Suyama, Y., Haile, J., Kjær, K. H., Larsen, N. K.,
- Drouzas, A. D., Willerslev, E., 2013. Molecular- and pollen-based vegetation analysis in lake sediments from
- 2690 central Scandinavia. Mol. Ecol. 22, 3511-3524. http://dx.doi.org/10.1111/mec.12298.
- Parducci, L., Väliranta, M., Sakari Salonen, J., Ronkainen, T., Matetovici, I., Fontana, S. L., Eskola, T., Sarala, P.,
- Suyama, Y., 2015. Proxy comparison in ancient peat sediments: pollen, macrofossil and plant DNA. Philos.
- 2693 Trans. R. Soc. Lond. B 370. online first. http://dx.doi.org/10.1098/rstb.2013.0382.
- Paulissen, E., Luthi, S. M., Grunert, P., Ćorić, S., Harzhauser, M., 2011. Integrated high-resolution stratigraphy of a
- Middle to Late Miocene sedimentary sequence in the central part of the Vienna Basin. Geol. Carp. 62, 155-169.
- Pawlowska, M. M., Butterfield, N. J., Brocks, J. J., 2013. Lipid taphonomy in the Proterozoic and the effect of
- microbial mats on biomarker preservation. Geology 41, 103-106.
- Pearson, P. N., Ezard, T. H. G., 2014. Evolution and speciation in the Eocene planktonic foraminifer *Turborotalia*.
- 2699 Paleobiology 40, 130-143.
- 2700 Peck, J. A., King, J. W., Colman, S. M., Kravchinsky, V. A., 1996. An 84-kyr paleomagnetic record from the
- sediments of Lake Baikal, Siberia. J. Geophys. Res. 101, 11365-11385.
- 2702 Pedersen, M. W., Ginolhac, A., Orlando, L., Olsen, J., Andersen, K., Holm, J., Funder, S., Willerslev, E., Kjær, K.
- 2703 H., 2013. A comparative study of ancient environmental DNA to pollen and macrofossils from lake sediments
- 2704 reveals taxonomic overlap and additional plant taxa. Quat. Sci. Rev. 75, 161-168.
- 2705 http://dx.doi.org/10.1016/j.quascirev.2013.06.006.

- 2706 Penkman, K. E. H., Kaufman, D. S., Maddy, D., Collins, M. J., 2008. Closed-system behaviour of the intra-
- 2707 crystalline fraction of amino acids in mollusc shells. Quat. Geochronol. 3, 2-25.
- Penkman, K. E. H., Preece, R. C., Bridgland, D. R., Keen, D. H., Meijer, T., Parfitt, S. A., White, T. S., Collins, M.
- J., 2011. A chronological framework for the British Quaternary based on *Bithynia* opercula. Nature 476, 446-
- **2710** 449.
- Penkman, K. E. H., Preece, R. C., Bridgland, D. R., Keen, D. H., Meijer, T., Parfitt, S. A., White, T. S., Collins, M.
- J., 2013. An aminostratigraphy for the British Quaternary based on *Bithynia* opercula. Quat. Sci. Rev. 61, 111-
- **2713** 134.
- Pepe, C., Giardini, M., Giraudi, C., Masi, A., Mazzini, I., Sadori, L., 2013. Plant landscape and environmental
- changes recorded in marginal marine environments: the ancient Roman harbour of Portus (Rome, Italy). Quat.
- 2716 Int. 303, 73-81.
- Prokopenko, A. A., Hinnov, L. A., Williams, D. F., Kuzmin, M. I., 2006. Orbital forcing of continental climate
- during the Pleistocene: a complete astronomically tuned climatic record from Lake Baikal, SE Siberia. Quat.
- 2719 Sci. Rev. 25, 3431-3457. http://dx.doi.org/10.1016/j.quascirev.2006.10.002.
- 2720 Quental, T. B., Marshall, C. R., 2010. Diversity dynamics: molecular phylogenies need the fossil record. Trends
- **2721** Ecol. Evol. 25, 434-441.
- 2722 R Development Core Team, 2015. R: A language and environment for statistical computing (R Foundation for
- 2723 Statistical Computing). Available at http://www.R-project.org, v3.3.1. Accessed June 20, 2015.
- Rabosky, D. L., 2010. Extinction rates should not be estimated from molecular phylogenies. Evolution 64, 1816-
- 2725 1824. http://dx.doi.org/10.1111/j.1558-5646.2009.00926.x
- 2726 Rabosky, D. L., 2014. Automatic detection of key innovations, rate shifts, and diversity-dependence on
- phylogenetic trees. PLoS ONE 9, e89543. http://dx.doi.org/10.1371/journal.pone.0089543.
- Rabosky, D. L., Goldberg, E. E., 2015. Model Inadequacy and Mistaken Inferences of Trait-Dependent Speciation.
- 2729 Syst. Biol. 64, 340-355. http://dx.doi.org/10.1093/sysbio/syu131.
- Rabosky, D. L., Hurlbert, A. H., 2015. Species richness at continental scales is dominated by ecological limits. Am.
- 2731 Nat. 185, 572-583. http://dx.doi.org/10.1086/680850.
- 2732 Rabosky, D. L., McCune, A. R., 2010. Reinventing species selection with molecular phylogenies. Trends Ecol.
- 2733 Evol. 25, 68-74. http://dx.doi.org/10.1016/j.tree.2009.07.002.
- 2734 Recasens, C., Ariztegui D., Maidana, N. I., Zolitschka, B., PASADO Scientific Team, 2015. Diatoms as indicators
- of hydrological and climatic changes in Laguna Potrok Aike (Patagonia) since the Late Pleistocene.

- 2736 Palaeogeogr. Palaeoclim. Palaeoecol. 417, 309–319. http://dx.doi.org/10.1016/j.palaeo.2014.09.021.
- Reed, J. M., Cvetkoska, A., Levkov, Z., Vogel, H., Wagner, B., 2010. The last glacial-interglacial cycle in Lake
- 2738 Ohrid (Macedonia/Albania): testing diatom response to climate. Biogeosciences 7, 3083-3094.
- Reinthal, P. N., Cohen, A. S., Dettman, D. L., 2011. Fish fossils as paleo-indicators of ichthyofauna composition
- and climatic change in Lake Malawi, Africa. Palaeogeogr. Palaeoclim. Palaeoecol. 303, 126-132.
- Rethemeyer, J., Schubotz, F., Talbot, H. M., Cooke, M. P., Hinrichs, K.-U., Mollenhauer, G., 2010. Distribution of
- polar membrane lipids in permafrost soils and sediments of a small high Arctic catchment. Org. Geochem. 41,
- 2743 1130-1145.
- Revell, L. J., 2012. Phytools: an R package for phylogenetic comparative biology (and other things). Methods Ecol.
- 2745 Evol. 3, 217-223. http://dx.doi.org/10.1111/j.2041-210X.2011.00169.x.
- 2746 Richter, G., Wedmann, S., 2005. Ecology of the Eocene Lake Messel revealed by analysis of small fish coprolites
- and sediments from a drilling core. Palaeogeogr. Palaeoclim. Palaeoecol. 223, 147-161.
- 2748 Rider, M., Kennedy, M., 2011. The Geological Interpretation of Well Logs, 3<sup>rd</sup> ed. Rider-French Consulting
- 2749 Limited.
- 2750 Rioual, P., Mackay, A. W., 2005. A diatom record of centennial resolution for the Kazantsevo Interglacial stage in
- Lake Baikal (Siberia). Glob. Planet. Chang. 46, 199-219.
- Ripley, B. D., 1976. The second-order analysis of stationary point processes. J. Appl. Probab. 13, 255-266.
- 2753 http://dx.doi.org/10.2307/3212829.
- 2754 Roberts, A. P., Tauxe, L., Heslop, D., 2013. Magnetic paleointensity stratigraphy and high-resolution Quaternary
- 2755 geochronology: successes and future challenges. Quat. Sci. Rev. 61, 1-16.
- 2756 http://dx.doi.org/10.1016/j.quascirev.2012.10.036.
- Roberts, A. P., Winklhofer, M., 2004. Why are geomagnetic excursions not always recorded in sediments?
- 2758 Constraints from post-depositional remanent magnetization lock-in modelling. Earth Planet. Sci. Lett. 227, 345-
- **2759** 359.
- Rogers, A. R., Harpending, H., 1992. Population growth makes waves in the distribution of pairwise genetic
- 2761 differences. Mol. Biol. Evol. 9, 552-569.
- 2762 Rohrssen, M., Love, G. D., Fischer, W., Finnegan, S., Fike, D. A., 2013. Lipid biomarkers record fundamental
- changes in the microbial community structure of tropical seas during the Late Ordovician Hirnantian glaciation.
- 2764 Geology 41, 127-130.
- Rose, D. T., Cox, E. J., 2014. What constitutes Gomphonema parvulum? Long-term culture studies show that some

- varieties of *G. parvulum* belong with other *Gomphonema* species. Plant Ecol. Evol. 147, 366-373.
- 2767 Round, F. E., Crawford, R., Mann, D. G., 1990. The Diatoms. Morphology and biology of the genera. Cambridge
- 2768 University Press, Cambridge, 747 pp.
- 2769 Røy, H., Kallmeyer, J., Adhikari, R. R., Pockalny, R., Jørgensen, B. B., D'Hondt, S., 2012. Aerobic microbial
- respiration in 86-million-year-old deep-sea red clay. Science 336, 922-925.
- Russell, J. M., Vogel, H., Konecky, B. L., Bijaksana, S., Huang, Y., Melles, M., Wattrus, N., Costa, K., King, J. W.,
- 2014. Glacial forcing of central Indonesian hydroclimate since 60,000 y B.P. Proc. Natl. Acad. Sci. USA 111,
- 2773 5100-5105.
- Russell, J., Bijaksana, S., 2012. The Towuti Drilling Project: paleoenvironments, biological evolution, and
- geomicrobiology of a tropical Pacific lake. Sci. Drill. 14, 68-71.
- 2776 Ryves, D. B., Battarbee, R. W., Juggins, S., Fritz, S. C., Anderson, N. J., 2006. Physical and chemical predictors of
- 2777 diatom dissolution in freshwater and saline lake sediments in North America and West Greenland. Limnol.
- 2778 Oceanogr. 51, 1355-1368.
- 2779 Sachse, D., Billault, I., Bowen, G. J., Chikaraishi, Y., Dawson, T. E., Feakins, S. J., Freeman, K. H., Magill, C. R.,
- McInerney, F. A., van der Meer, M. T. J., Polissar, P. J., Robins, R. J., Sachs, J. P., Schmidt, H.-L., Sessions, A.
- L., White, J. W. C., West, J. B., Kahmen, A., 2012. Molecular paleohydrology: interpreting the hydrogen-
- isotopic composition of lipid biomarkers from photosynthesizing organisms. Annu. Rev. Earth Planet. Sci. 40,
- **2783** 221-249.
- 2784 Sachse, D., Radke, J., Gleixner, G., 2004. Hydrogen isotope ratios of recent lacustrine sedimentary *n*-alkanes record
- 2785 modern climate variability. Geochim. Cosmochim. Acta 68, 4877-4889.
- 2786 Sadori, L., Koutsodendris, A., Masi, A., Bertini, A., Combourieu-Nebout, N., Francke, A., Kouli, K., Joannin, S.,
- Mercuri, A. M., Panagiotopoulos, K., Peyron, O., Torri, P., Wagner, B., Zanchetta, G., Donders, T. H., 2016.
- Pollen-based paleoenvironmental and paleoclimatic change at Lake Ohrid (south-eastern Europe) during the
- past 500 ka. Biogeosci. 13, 1423-1437. http://dx.doi.org/10.5194/bg-13-1423-2016.
- 2790 Sadori, L., Mercuri, A. M., Mariotti Lippi, M., 2010. Reconstructing past cultural landscape and human impact
- using pollen and plant macroremains. Plant Biology 144, 940-951.
- 2792 http://dx.doi.org/10.1080/11263504.2010.491982.
- 2793 Salzburger, W., Van Bocxlaer, B., Cohen, A. S., 2014. Ecology and evolution of the African Great Lakes and their
- faunas. Annu. Rev. Ecol. Evol. Syst. 45, 519-545. http://dx.doi.org/10.1146/annurev-ecolsys-120213-091804.
- Saros, J. E., Stone, J. R., Pederson, G.T., Slemmons, K. E. H., Spanbauer, T., Schliep, A., Cahl, D., Williamson, C.

- E., Engstrom, D. R., 2012. Climate-induced changes in lake ecosystem structure inferred from coupled neo- and
- paleoecological approaches. Ecology 93, 2155-2164.
- 2798 Schluter, D., 2000. The ecology of adaptive radiation, Oxford Series in Ecology and Evolution. Oxford University
- 2799 Press, Oxford.
- 2800 Schmieder, R., Edwards, R. 2011. Quality control and preprocessing of metagenomic datasets. Bioinformatics 27,
- 2801 863-864.
- Scholz, C. A., Klitgord, K. D., Hutchinson, D. R., Ten Brink, U. S., Zonenshain, L. P., Golmshtok, A. Y., Moore,
- 2803 T. C., 1993. Results of 1992 seismic reflection experiment in Lake Baikal. Eos, Trans. Amer. Geophys. Union
- 2804 74, 465-470.
- 2805 Scholz, C. A., Cohen, A. S., Johnson, T. C., King, J., Talbot, M. R., Brown, E. T., 2011. Scientific drilling in the
- 2806 Great Rift Valley: the 2005 Lake Malawi Scientific Drilling Project an overview of the past 145,000 years of
- 2807 climate variability in Southern Hemisphere East Africa. Palaeogeogr. Palaeoclimatol. Palaeoecol. 303, 3-19.
- 2808 http://dx.doi.org/10.1016/j.palaeo.2010.10.030.
- 2809 Schön, I., Martens, K., 2004. Adaptive, pre-adaptive and non-adaptive components of radiations in ancient lakes: a
- 2810 review. Org. Divers. Evol. 4, 137-156. http://dx.doi.org/10.1016/j.ode.2004.03.001.
- 2811 Schön, I., Martens, K., 2011. Molecular analyses of ostracod flocks from Lake Baikal and Lake Tanganyika.
- 2812 Hydrobiologia 682, 91-110. http://dx.doi.org/10.1007/s10750-011-0935-6.
- 2813 Schouten, S., Hopmans, E. C., Sinninghe Damsté, J. S., 2013. The organic geochemistry of glycerol dialkyl
- 2814 glycerol tetraether lipids: A review. Org. Geochem. 54, 19-61.
- 2815 Schreiber, K., Hauffe, T., Albrecht, C., Wilke, T., 2012. The role of barriers and gradients in differentiation
- processes of pyrgulinid microgastropods of Lake Ohrid. Hydrobiologia 682, 61-73.
- 2817 http://doi.org/10.1007/s10750-011-0864-4.
- 2818 Schüler, L., Hemp, A., Behling, H., 2014. Relationship between vegetation and modern pollen-rain along an
- 2819 elevational gradient on Kilimanjaro, Tanzania. Holocene 24, 702-713.
- 2820 Schultheiß, R., Van Bocxlaer, B., Wilke, T., Albrecht, C., 2009. Old fossils-young species: evolutionary history of
- an endemic gastropod assemblage in Lake Malawi, Proc. R. Soc. Lond. B 276, 2837-2846.
- 2822 http://dx.doi.org/10.1098/rspb.2009.0467.
- 2823 Schultheiß, R., Wilke, T., Jørgensen, A., Albrecht, C., 2011. The birth of an endemic species flock: demographic
- history of the Bellamya group (Gastropoda, Viviparidae) in Lake Malawi. Biol. J. Linn. Soc. 102, 130-143.
- 2825 http://dx.doi.org/10.1111/j.1095-8312.2010.01574.x.

- 2826 Seddon, A.W.R., Mackay, A.W., Baker, A.G. et al., 2014. Looking forward through the past: identification of 50
- priority research questions in palaeoecology. J. Ecol., 102, 256-267. http://dx.doi.org/10.1111/1365-
- **2828** 2745.12195).
- Shanahan, T. M., Peck, J. A., McKay, N., Heil Jr, C. W., King, J., Forman, S. L., Hoffmann, D. L., Richards, D. A.,
- 2830 Overpeck, J. T., Scholz, C., 2013. Age models for long lacustrine sediment records using multiple dating
- approaches An example from Lake Bosumtwi, Ghana. Quat. Geochronol. 15, 47-60.
- 2832 http://dx.doi.org/10.1016/j.quageo.2012.12.001.
- Sherbakov, D. Y., 1999. Molecular phylogenetic studies on the origin of biodiversity in Lake Baikal. Trends Ecol.
- 2834 Evol. 14, 92-95. http://dx.doi.org/10.1016/S0169-5347(98)01543-2.
- Shi, J. J., Rabosky, D. L., 2015. Speciation dynamics during the global radiation of extant bats. Evolution 6, 1528-
- 2836 1545. http://dx.doi.org/10.1111/evo.12681.
- Silvestro, D., Schnitzler, J., Liow, L. H., Antonelli, A., Salamin, N., 2014. Bayesian estimation of speciation and
- extinction from incomplete fossil occurrence data. Syst. Biol. 63, 349-367.
- 2839 http://dx.doi.org/10.1093/sysbio/syu006.
- Smith, D. M., 2012. Exceptional preservation of insects in lacustrine environments. Palaios 27, 346-353.
- 2841 Slater, G. J., Harmon, L. J., Alfaro, M. E., 2012. Integrating fossils with molecular phylogenies improves inference
- 2842 of trait evolution. Evolution 66, 3931-3944. http://dx.doi.org/10.1111/j.1558-5646.2012.01723.x
- 2843 Snyder, J. A., Cherepanova, M. V., Bryan, A., 2013. Dynamic diatom response to changing climate 0-1.2Ma at
- Lake El'gygytgyn, Far East Russian Arctic. Clim. Past 9, 1309-1319.
- Sorenson, L., Santini, F., Alfaro, M. E., 2014. The effect of habitat on modern shark diversification. J. Evol. Biol.
- **2846** 27, 1536-1548.
- 2847 Stadler, T., 2011a. Mammalian phylogeny reveals recent diversification rate shifts. Proc. Natl. Acad. Sci. USA 108,
- 2848 6187-6192. http://dx.doi.org/10.1073/pnas.1016876108.
- 2849 Stadler, T., 2011b. Inferring speciation and extinction processes from extant species data. Proc. Natl. Acad. Sci.
- 2850 USA 108, 16145-16146. http://dx.doi.org/10.1073/pnas.1113242108.
- 2851 Stager, J. C., Cocquyt, C., Bonnefille, R., Weyhenmeyer, C., Bowerman, N., 2009. A late Holocene paleoclimatic
- 2852 history of Lake Tanganyika, East Africa. Quat. Res. 72, 47-56. http://dx.doi.org/10.1016/j.yqres.2009.04.003.
- 2853 Stelbrink, B., Shirokaya, A. A., Clewing, C., Sitnikova, T. Y., Prozorova, L. A., Albrecht, C., 2015. Conquest of the
- deep, old and cold: an exceptional limpet radiation in Lake Baikal. Biol. Lett. 11, 20150321.
- 2855 http://dx.doi.org/10.1098/rsbl.2015.0321.

- 2856 Stevens, L., Djamali, M., Andrieu-Ponel, V., de Beaulieu, J.-L., 2012. Hydroclimatic variations over the last two
- glacial/interglacial cycles at Lake Urmi. Iran. J. Paleolimnol. 47, 645-660.
- Stockhecke, M., Kwiecien, O., Vigliotti, L., Anselmetti, F. S., Beer, J., Çağatay, M. N., Channell, J. E. T., Kipfer,
- 2859 R., Lachner, J., Litt, T., Pickarski, N., Sturm, M., 2014. Chronostratigraphy of the 600,000 year old continental
- 2860 record of Lake Van (Turkey), Quat. Sci. Rev. 104, 8-17. http://dx.doi.org/10.1016/j.quascirev.2014.04.008.
- Stoermer, E. F., Edlund, M. B., 1999. No paradox in the plankton? Diatom communities in large lakes. In:
- Mayama, S., Idei, M., Koizumi, I. (Eds.), Proceedings of the 14th International Diatom Symposium. Koeltz,
- 2863 Königstein, pp. 49-61.
- Storvall, H., Ramsköld, D., Sandberg, R., 2013. Efficient and comprehensive representation of uniqueness for next-
- generation sequencing by minimum unique length analyses. PLoS ONE 8, e53822.
- 2866 http://dx.doi.org/10.1371/journal.pone.0053822.
- Sulpizio, R., Alçiçek, M. C., Zanchetta, G., Solari, L., 2013. Recognition of the Minoan tephra in the Acigöl Basin,
- western Turkey: implications for inter-archive correlations and fine ash dispersal. J. Quat. Sci. 28, 329-335.
- 2869 http://dx.doi.org/10.1002/jqs.2630.
- Sulpizio, R., Zanchetta, G., D'Orazio, M., Vogel, H., Wagner, B., 2010. Tephrostratigraphy and tephrochronology
- 2871 of lakes Ohrid and Prespa, Balkans. Biogeosciences 7, 3273-3288. http://dx.doi.org/10.5194/bg-7-3273-2010.
- 2872 Sutton, P. A., Rowland, S. J., 2012. High temperature gas chromatography–time-of-flight-mass spectrometry
- 2873 (HTGC–ToF-MS) for high-boiling compounds. J. Chromatogr. A 1243, 69-80.
- 2874 Sykes, G. A., Collins, M. J., Walton, D. I., 1995. The significance of a geochemically isolated intracrystalline
- fraction within biominerals. Org. Geochem. 23, 1059-1065.
- Taft, L., Wiechert, U., Riedel, F., Weynell, M., Zhang, H., 2012. Sub-seasonal oxygen and carbon isotope
- variations in shells of modern *Radix* sp. (Gastropoda) from the Tibetan Plateau: Potential of a new archive for
- palaeoclimatic studies. Quaternary Sci. Rev. 34, 44-56. http://dx.doi.org/10.1016/j.quascirev.2011.12.006.
- Takahata, N., 2007. Molecular Clock: An Anti-neo-Darwinian Legacy. Genetics 176, 1-6.
- Takahashi, T., Moreno, E., 2015. A RAD-based phylogenetics for *Orestias* fishes from Lake Titicaca. Mol.
- 2881 Phylogenet. Evol. 93, 307-317.
- Takemura, K., Haraguchi, T., Kusumoto, S., Itoh, Y., 2013. Tectonic basin formation in and around Lake Biwa,
- 2883 central Japan. In: Ito, Y. (Ed.), Mechanism of sedimentary basin formation multidisciplinary approach on
- active plate margins. InTech, Rijeka, pp. 209-229.
- Talbot, H. M., Watson, D. F., Pearson, E. J., Farrimond, P., 2003. Diverse biohopanoid compositions of non-marine

- 2886 sediments. Org. Geochem. 34, 1353-1371.
- Talbot, M. R., Kelts, K., 1986. Primary and diagenetic carbonates in the anoxic sediments of Lake Bosumtwi,
- 2888 Ghana. Geology 14, 912-916.
- Tauxe, L., 1993. Sedimentary records of relative paleointensity of the geomagnetic field: theory and practice. Rev.
- 2890 Geophys. 31, 319-319.
- Taviani, M., Beu, A. G., Jonkers, H. A., 2000. Macrofossils from CRP-2/2A, Victoria Land Basin, Antarctica.
- 2892 Terra Antarctica 7, 513-526.
- Teranes, J. L., McKenzie, J. A., 2001. Lacustrine oxygen isotope record of 20<sup>th</sup>-century climate change in central
- Europe: evaluation of climatic controls on oxygen isotopes in precipitation. J. Paleolimnol. 26, 131-146.
- Thomas, C., Ionescu, D., Ariztegui, D., DSDDP Scientific Team, 2014. Archaeal populations in two distinct
- sedimentary facies of the subsurface of the Dead Sea. Mar. Genomics 17, 53-62.
- Thomas, C., Ionescu, D., Ariztegui, D., DSDDP Scientific Team, 2015. Climate ruling life in a hypersaline
- subsurface: Identifying microbial populations in the Dead Sea seep sediments by 16S rRNA gene sequence
- analysis. Geobiology 13, 546-561. http://dx.doi.org/10.1111/gbi.12151.
- Thomas, G. H., Freckleton, R. P., 2012. MOTMOT: models of trait macroevolution on trees. Methods Ecol. Evol.
- 2901 3, 145-151. http://dx.doi.org/10.1111/j.2041-210X.2011.00132.x.
- Tierney, J. E., Russell, J. M., Huang, Y., 2010. A molecular perspective on Late Quaternary climate and vegetation
- change in the Lake Tanganyika basin, East Africa. Quat. Sci. Rev. 29, 787-800.
- Tierney, J. E., Schouten, S., Pitcher, A., Hopmans, E. C., Sinninghe Damsté, J. S., 2012. Core and intact polar
- 2905 glycerol dialkyl glycerol tetraethers (GDGTs) in Sand Pond, Warwick, Rhode Island (USA): insights into the
- origin of lacustrine GDGTs. Geochim. Cosmochim. Acta 77, 561-581.
- Tolu, J., Gerber, L., Boily, J. F., Bindler, R., 2015. High-throughput characterization of sediment organic matter by
- 2908 pyrolysis-gas chromatography/mass spectrometry and multivariate curve resolution: a promising analytical tool
- in (paleo)limnology. Anal. Chim. Acta 880, 93-102.
- Tomlinson, E. L., Smith, V. C., Albert, P. G., Aydar, E., Civetta, L., Cioni, R., Çubukçu, E., Gertisser, R., Isaia, R.,
- Menzies, M. A., Orsi, G., Rosi, M., Zanchetta, G., 2015. The major and trace element glass compositions of the
- productive Mediterranean volcanic sources: tools for correlating distal tephra layers in and around Europe.
- 2913 Quat. Sci. Rev. 118, 48-66. http://dx.doi.org/10.1016/j.quascirev.2014.10.028.
- 2914 Towe, K. M., 1980. Preserved organic ultrastructure: an unreliable indicator for Paleozoic amino acid
- biogeochemistry. In: Hare, P. E., Hoering, T. C., King, K., Jr. (Eds.), Biogeochemistry of Amino Acids. Wiley,

- 2916 New York, pp. 65-74.
- Trajanovski, S., Albrecht, C., Schreiber, K., Schultheiß, R., Stadler, T., Benke, M., Wilke, T., 2010. Testing the
- 2918 spatial and temporal framework of speciation in an ancient lake species flock: the leech genus Dina (Hirudinea:
- 2919 Erpobdellidae) in Lake Ohrid. Biogeosciences 7, 3387-3402. http://dx.doi.org/10.5194/bg-7-3387-2010.
- Trondman, A.-K., Gaillard, M.-J., Mazier, F., Sugita, S., Fyfe, R., Nielsen, A. B., Twiddle, C., Barratt, P., Birks, H.
- J. B., Bjune, A. E., Björkman, L., Broström, A., Caseldine, C., David, R., Dodson, J., Dörfler, W., Fischer, E.,
- Van Geel, B., Giesecke, T., Hultberg, T., Kalnina, L., Kangur, M., Van der Knaap, P., Koff, T., Kuneš, P.,
- Lagerås, P., Latałowa, M., Lechterbeck, J., Leroyer, C., Leydet, M., Lindbladh, M., Marquer, L., Mitchell, F. J.
- G., Odgaard, B. V., Peglar, S. M., Persson, T., Poska, A., Rösch, M., Seppä, H., Veski, S., Wick, L., 2015.
- Pollen-based quantitative reconstructions of Holocene regional vegetation cover (plant-functional types and
- land-cover types) in Europe suitable for climate modelling. Glob. Chang. Biol. 21, 676-697.
- Tzedakis, P. C., Andrieu, V., Birks, H. J. B., De Beaulieu, J.-L., Crowhurst, S., Follieri, M., Hooghiemstra, H.,
- Magri, D., Reille, M., Sadori, L., Shackleton, N. J., Wijmstra, T. A., 2001. Establishing a terrestrial
- 2929 chronological framework as a basis for biostratigraphical comparisons. Quat. Sci. Rev. 20, 1583-1592.
- Tzedakis, P. C., Andrieu, V., De Beaulieu, J.-L., Crowhurst, S., Follieri, M., Hooghiemstra, Magri, D., Reille, M.,
- 2931 Sadori, L., Shackleton, N. J., Wijmstra, T. A., 1997. Comparison of terrestrial and marine records of changing
- 2932 climate of the last 500,000 years. Earth Planet. Sci. Lett. 150, 171-176.
- 2933 Urey, H. C., Lowenstam, H. A., Epstein, S., McKinney, C. R., 1951. Measurement of palaeotemperatures and
- temperatures of the Upper Cretaceous of England, Denmark and Southeastern United States. Geol. Soc. Am.
- 2935 Bull. 62, 399-416.
- Van Bocxlaer, B., Clewing, C., Etimosundja, J.-P. M., Kankonda, A., Ndeo, O. W., Albrecht, C., 2015. Recurrent
- 2937 camouflaged invasions and dispersal of an Asian freshwater gastropod in tropical Africa. BMC Evol. Biol. 15,
- 2938 1-18. http://dx.doi.org/10.1186/s12862-015-0296-2.
- Van Bocxlaer, B., Hunt, G., 2013. Morphological stasis in an ongoing gastropod radiation from Lake Malawi. Proc.
- 2940 Natl. Acad. Sci. USA 110, 13892-13897. http://dx.doi.org/10.1073/pnas.1308588110.
- 2941 Van Bocxlaer, B., Van Damme, D., Feibel, C., 2008. Gradual versus punctuated equilibrium evolution in the
- Turkana Basin molluscs: Evolutionary events or biological invasions. Evolution 62, 511-520. http://dx.doi.org/
- 2943 10.1111/j.1558-5646.2007.00296.x.
- Vogel, H., Rosén, P., Wagner, B., Melles, M., Persson, P., 2008. Fourier transform infrared spectroscopy, a new
- 2945 cost-effective tool for quantitative analysis of biogeochemical properties in long sediment records. J.

- 2946 Paleolimnol. 40, 689-702.
- Vogel, H., Wagner, B., Zanchetta, G., Sulpizio, R., Rosén, P., 2010b. A paleoclimate record with
- tephrochronological age control for the last glacial-interglacial cycle from Lake Ohrid, Albania and Macedonia.
- 2949 J. Paleolimnol. 41, 407-430.
- Vogel, H., Zanchetta, G., Sulpizio, R., Wagner, B., Nowaczyk, N., 2010a. A tephrostratigraphic record for the last
- 2951 glacial-interglacial cycle from Lake Ohrid, Albania and Macedonia. J. Quat. Sci. 25, 320-338.
- 2952 http://dx.doi.org/10.1002/jqs.1311.
- Volkman, J. K., Barrett, S. M., Blackburn, S. I., Mansour, M. P., Sikes, E. L., Gelin, F., 1998. Microalgal
- biomarkers: a review of recent research developments. Org. Geochem. 29, 1163-1179.
- von Rintelen, T., Wilson, A. B., Meyer, A., Glaubrecht, M., 2004. Escalation and trophic specialization drive
- adaptive radiation of freshwater gastropods in ancient lakes on Sulawesi, Indonesia. Proc. R. Soc. Lond. B Biol.
- 2957 Sci. 271, 2541-2549. http://dx.doi.org/10.1098/rspb.2004.2842.
- von Rintelen, K., Glaubrecht, M., Schubart, C. D., Wessel, A., von Rintelen, T., 2010. Adaptive radiation and
- ecological diversification of Sulawesi's ancient lake shrimps. Evolution 64, 3287-3299.
- Vuillemin, A., Ariztegui, D., De Coninck, A., Lücke, A., Mayr, C., Schubert, C., PASADO Scientific Team, 2013b.
- Origin and significance of diagenetic concretions in sediments of Laguna Potrok Aike, southern Argentina. J.
- 2962 Paleolimnol. 50, 275-291.
- Vuillemin, A., Ariztegui, D., Lücke, A., Mayr, C., PASADO Scientific Team, 2014a. Paleoenvironmental
- 2964 conditions define current sustainability of microbial populations in Laguna Potrok Aike sediments, Argentina.
- 2965 Aquat. Sci. 76, 101-114.
- Vuillemin, A., Ariztegui, D., Nobbe, G., Schubert, C., PASADO Scientific Team, 2014b. Influence of
- methanogenic populations in Holocene lacustrine sediments revealed by clone libraries and fatty acid
- biogeochemistry. Geomicrobiol. J. 31, 285-298.
- Vuillemin, A., Ariztegui, D., PASADO Scientific Team, 2013a. Geomicrobiological investigations in subsaline
- maar lake sediments over the last 1500 years. Quat. Sci. Rev. 71, 119-130.
- Vuillemin, A., Ariztegui, D., Vasconcelos, C., PASADO Scientific Drilling Party, 2010. Establishing sampling
- procedures in lake cores for subsurface biosphere studies: Assessing in situ microbial activity. Sci. Drill. 10, 35-
- **2973** 39.
- Wagner, B., Leng, M., Wilke, T., Böhm, A., Panagiotopoulos, K., Vogel, H., Lacey, J., Zanchetta, G., Sulpizio, R.,
- 2975 2014b. Distinct lake level lowstand in Lake Prespa (SE Europe) at the timing of the 74 (75) ka Toba eruption.

- 2976 Clim. Past 10, 261-267. http://dx.doi.org/10.5194/cp-10-261-2014.
- Wagner, B., Lotter, A. F., Nowaczyk, N., Reed, J.M., Schwalb, A., Sulpizio, R., Valsecchi, V., Wessels, M.,
- Zanchetta, G., 2009. A 40,000-year record of environmental change from ancient Lake Ohrid (Albania and
- 2979 Macedonia). J. Paleolimnol. 41, 407-430.
- 2980 Wagner, B., Wilke, T., Krastel, S., Zanchetta, G., Sulpizio, R., Reicherter, K., Leng, M., Grazhdani, A.,
- Trajanovski, S., Francke, A., Lindhorst, K., Levkov, Z., Cvetkoska, A., Reed, J., Zhang, X., Lacey, J., Wonik,
- T., Baumgarten H., 2014a. The SCOPSCO drilling project recovers more than 1.2 million years of history from
- 2983 Lake Ohrid. Sci. Drill. 17, 19-29. http://dx.doi.org/10.5194/sd-17-19-2014.
- Wagner, C. E., Harmon, L. J., Seehausen, O., 2014c. Cichlid species-area relationships are shaped by adaptive
- 2985 radiations that scale with area. Ecol. Lett. 17, 583-592. http://dx.doi.org/10.1111/ele.12260.
- Wagner, C. E., Harmon, L. J., Seehausen, O., 2012. Ecological opportunity and sexual selection together predict
- 2987 adaptive radiation. Nature 487, 366-369. http://dx.doi.org/10.1038/nature11144.
- Warnock, R. C., Parham, J. F., Joyce, W. G., Lyson, T. R., Donoghue, P. C., 2015. Calibration uncertainty in
- 2989 molecular dating analyses: there is no substitute for the prior evaluation of time priors. Proc. R. Soc. Lond. B
- 2990 282, 20141013.
- Weber, M. E., Niessen, F., Kuhn, G., Wiedicke, M., 1997. Calibration and application of marine sedimentary
- physical properties using a multi-sensor core logger. Mar. Geol. 136, 151-172.
- Wehmiller, J. F., 2012. United States Quaternary coastal sequences and molluscan racemization geochronology –
- What have they meant for each other over the past 45 years? Quat. Geochronol. 16, 3-20.
- Weijers, J. W. H., Schouten, S., van den Donker, J. C., Hopmans, E. C., Sinninghe Damsté, J. S., 2007.
- Environmental controls on bacterial tetraether membrane lipid distribution in soils. Geochim. Cosmochim. Acta
- **2997** 71, 703-713.
- 2998 Weiss, J. D., Cotterill, F. P. D., Schliewen, U. K., 2015. Lake Tanganyika a "melting pot" of ancient and young
- cichlid lineages (Teleostei: Cichlidae)? PLoS ONE 10, e0125043.
- 3000 http://dx.doi.org/10.1371/journal.pone.0125043.
- 3001 Welander, P. V., Coleman, M. L., Sessions, A. L., Summons, R. E., Newman, D. K., 2012. Identification of a
- methylase required for 2-methylhopanoid production and implications for the interpretation of sedimentary
- 3003 hopanes. Proc. Natl. Acad. Sci. USA 107, 8537-8542.
- Wesselingh, F. P., 2007. Long-lived lake molluscs as island faunas: a bivalve perspective. In: Renema, W. (Ed.),
- Biogeography, time and place: distributions, barriers and islands. Springer, Dordrecht, pp. 275-314.

- Whitman, W. B., Coleman, D. C., Wiebe, W. J., 1998. Prokaryotes: The unseen majority. Proc. Natl. Acad. Sci.
- 3007 USA 95, 6578-6583.
- 3008 Wick, L., Lemcke, G., Sturm, M., 2003. Evidence of Lateglacial and Holocene climatic change and human impact
- in eastern Anatolia: high-resolution pollen, charcoal, isotopic and geochemical records from the laminated
- sediments of Lake Van, Turkey. Holocene 13, 665-675.
- Wilke, T., 2004. How dependable is a non-local molecular clock? A reply to Hausdorf et al., 2003. Mol.
- 3012 Phylogenet. Evol. 30, 835-840.
- Wilke, T., Schultheiß, R., Albrecht, C., 2009. As time goes by: a simple fool's guide to molecular clock approaches
- in invertebrates. Am. Malacol. Bull. 27, 25-45. http://dx.doi.org/10.4003/006.027.0203.
- Wilkie, K. M. K., Chapligin, B., Meyer, H., Burns, S., Petsch, S., Brigham-Grette, J., 2013. Modern isotope
- 3016 hydrology and controls on δD of plant leaf waxes at Lake El'gygytgyn, NE Russia. Clim. Past 9, 335-352.
- Willerslev, E., Davison, J., Moora, M., Zobel, M., Coissac, E., Edwards, M. E., Lorenzen, E. D., Vestergård, M.,
- Gussarova, G., Haile, J., Craine, J., Gielly, L., Boessenkool, S., Epp, L. S., Pearman, P. B., Cheddadi, R.,
- Murray, D., Bråthen, K. A., Yoccoz, N., Binney, H., Cruaud, C., Wincker, P., Goslar, T., Alsos, I. G.,
- Bellemain, E., Brysting, A. K., Elven, R., Sønstebø, J. H., Murton, J., Sher, A., Rasmussen, M., Rønn, R.,
- Mourier, T., Cooper, A., Austin, J., Möller, P., Froese, D., Zazula, G., Pompanon, F., Rioux, D., Niderkorn, V.,
- Tikhonov, A., Savvinov, G., Roberts, R. G., MacPhee, R. D., Gilbert, M. T., Kjær, K. H., Orlando, L.,
- Brochmann, C., Taberlet, P., 2014. Fifty thousand years of Arctic vegetation and megafaunal diet. Nature 506,
- 3024 47-51. http://dx.doi.org/10.1038/nature12921.
- Willerslev, E., Cappellini, E., Boomsma, W., Nielsen, R., Hebsgaard, M. B., Brand, T. B., Hofreiter, M., Bunce,
- 3026 M., Poinar, H. N., Dahl-Jensen, D., Johnsen, S., Steffensen, J. P., Bennike, O., Schwenninger, J.-L., Nathan, R.,
- Armitage, S., De Hoog, C.-J., Alfimoc, V., Christl, M., Beer, J., Muscheler, R., Barker, J., Sharp, M., Penkman,
- 3028 K. E. H., Haile, J., Taberlet, P., Gilbert, M. T. P., Casoli, A., Campani, E., Collins, M. J., 2007. Ancient
- 3029 Biomolecules from Deep Ice Cores Reveal a Forested Southern Greenland. Science 317, 111-114.
- Williamson, P. G., 1981. Paleontological documentation of speciation in Cenozoic mollusks from Turkana Basin.
- 3031 Nature 293, 437-443.
- 3032 Williamson, P. G., 1985. Evidence for an early Plio-Pleistocene rainforest expansion in East Africa. Nature 315,
- 3033 487-489.
- Wilson, A. B., Glaubrecht, M., Meyer, A., 2004. Ancient lakes as evolutionary reservoirs: evidence from the
- thalassoid gastropods of Lake Tanganyika. Proc. R. Soc. Lond. B 271, 529-536.

- Winder, M., Reuter, J. E., Schladow, S. G., 2009. Lake warming favours small-sized planktonic diatom species.
- 3037 Proc. R. Soc. Lond. B 276, 427-435. http://dx.doi.org/0.1098/rspb.2008.1200.
- Wulf, S., Kraml, M., Keller, J., 2008. Towards a detailed distal tephrostratigraphy in the Central Mediterranean:
- The last 20,000 yrs record of Lago Grande di Monticchio. J. Volcanol. Geotherm. Res. 177, 118-132.
- 3040 http://dx.doi.org/10.1016/j.jvolgeores.2007.10.009.
- Wysocka, A., Grabowski, M., Sworobowicz, L., Mamos, T., Burzyński, A., Sell, J., 2014. Origin of the Lake Ohrid
- gammarid species flock: ancient local phylogenetic lineage diversification. J. Biogeogr. 41, 1758-1768.
- 3043 http://dx.doi.org/10.1111/jbi.12335.
- 3044 Young, K. A., Snoeks, J., Seehausen, O., 2009. Morphological diversity and the roles of contingency, chance and
- determinism in african cichlid radiations. PloS ONE 4, e4740. http://dx.doi.org/10.1371/journal.pone.0004740.
- 3046 Zanchetta, G., Regattieri, E., Giaccio, B., Wagner, B., Sulpizio, R., Francke, A., Vogel, H., Sadori, L., Masi, A.,
- 3047 Sinopoli, G., Lacey, J.H., Leng, M. L., Leicher, N., 2015. Aligning MIS5 proxy records from Lake Ohrid
- 3048 (FYROM) with independently dated Mediterranean archives: implications for core chronology. Biogeosci.
- 3049 Discuss. 12, 15461–15493. http://dx.doi.org/10.5194/bgd-12-15461-2015.
- Zarzycki, P. K., Portka, J. K., 2015. Recent advances in hopanoids analysis: Quantification protocols overview,
- main research targets and selected problems of complex data exploration. J. Steroid Biochem. Mol. Biol. 153, 3-
- 3052 26.
- Zhang, X. S., Reed, J. M., Lacey, J. H., Francke, A., Leng, M. J., Levkov, Z., Wagner, B., 2016. Complexity of
- 3054 diatom response to Lateglacial and Holocene climate and environmental change in ancient, deep and
- 3055 oligotrophic Lake Ohrid (Macedonia and Albania). Biogeosciences 13, 1351-1365.
- 3056 http://dx.doi.org/10.5194/bg-13-1351-2016.
- 3057 Zuckerkandl, E., Pauling, L., 1965. Evolutionary divergence and convergence in proteins. In: Bryson, V., Vogel H.
- J. (Eds.), Evolving Genes and Proteins. Academic Press, New York, pp. 97-166.